

THE

NEW ZEALAND GAZETTE.

Published by Authority.

WELLINGTON, THURSDAY, DECEMBER 5, 1912.

Change of Name of Township of Mangaroa to Township of Ohura.

(L.S.) ISLINGTON, Governor.

A PROCLAMATION.

W HEREAS the Council of the County of Ohura has, by resolution adopted at an ordinary meeting thereof, requested that the name of the township situated in the County of Ohura and known as "Mangarca" be altered to "Ohura":

altered to "Ohura": Now, therefore, in pursuance and exercise of the powers and authorities conferred on me by the Designation of Districts Act, 1908, and the Designation of Districts Amendment Act, 1909, and of all other powers and authorities enabling me in this behalf, I, John Poynder Dickson-Poynder, Baron Islington, the Governor of the Dominion of New Zealand, do hereby proclaim and declare that the name of the township now known as "Mangaroa" shall be and the same is hereby altered to "Ohura," and do assign the last-mentioned name to such township accordingly; and also do hereby proclaim and declare that this Proclamation shall take effect on and after the first day of March, one thousand nine hundred and thirteen, not being earlier than six months after the first publication thereof in the Gazette.

Given under the hand of His Excellency the Right Honourable John Poynder Dickson - Poynder, Baron Islington, Governor and Commander-in-Chief in and over His Majesty's Dominion of New Zealand and its Dependencies; and issued under the Seal of the said Dominion, at the Government House, at Wellington, this eighth day of August, in the year of our Lord one thousand nine hundred and twelve.

H. D. BELL, Minister of Internal Affairs.

GOD SAVE THE KING !

Land proclaimed as a Road, and Road closed, in Block XI, Opaheke Survey District, Auckland Land District.

(L.S.) ISLINGTON, Governor. A PROCLAMATION.

A PROCLAMATION. I pursuance and exercise of the powers conferred by section eleven of the Land Act, 1908, I, John Poynder Dickson-Poynder, Baron Islington, the Governor of the Dominion of New Zealand, do hereby, with the consent of the owner of the land described in the First Schedule hereto, and of the Franklin County Council, being the local authority in whose district the said land is situated, proclaim as a road the land described in the First Schedule hereto; and also do hereby, with the like consents as aforesaid, proclaim as closed the road described in the Second Schedule hereto, which is not required by reason of the road described in the First Schedule hereto.

FIRST S	CHEDULE.
---------	----------

	LAND PROCLAIMED AS A ROAD.							
Approximate Area of the Piece of Land proclaimed as a Road.	Being Portion of Section	Situated in Block	Situated in Survey District of	Shown on Plan	Coloured on Pian			
A. R. P. 5 2 13	13, Otau Parish	XI	Opaheke	L. & S. 1912/1051	Red.			
	SECOND		HEDULE.					
	Roa	D CL	OSED.					
Approximate Area of the Piece of Road closed.	Passing through Section	Situated in Block	Situated in Survey District of	Shown an Plan	Coloured on Plan			
A. B. P. 8 0 5	13, Otau Parish	XI	Opaheke	L. & S. 1912/1051	Green.			

ERATUM. — In the Proclamation dated the 11th November, 1912, and published in *Gazette* No. 85, of the 21st November, 1912, page 3291, declaring that an education reserve in Auckland Land District shall be sold, *for* "Puniu Parish" *read* "Puni Parish." All in the Auckland Land District; as the same are more as above mentioned, and deposited in the Head Office, Department of Lands and Survey, at Wellington.

Given under the hand of His Excellency the Right Honourable John Poynder Dickson-Poynder, Baron Islington, Governor and Commander-in-Chief in and over His Majesty's Dominion of New Zealand and its Dependencies; and issued under the Seal of the said Dominion, at the Government House, at Wellington, this twentieth day of November, in the year of our Lord one thousand nine hundred and twelve.

H. D. BELL, For Minister of Lands.

GOD SAVE THE KING !

Declaring Land reserved under the Land Act, 1892, for the Preservation of Scenery to be a Scenic Reserve under the Scenery Preservation Act, 1908.

ISLINGTON, Governor. (L.S.) A PROCLAMATION.

WHEREAS the land described in the Schedule hereto was by Warrant dated the twentieth day of Devv was by warrant dated the twentieth day of De-cember, one thousand nine hundred, permanently reserved for the preservation of scenery under the provisions of the Land Act, 1892: And whereas it is expedient that the said land should be declared a reserve under the Scenery Preservation Act, 1908: Now, therefore, I, John Poynder Dickson-Poynder, Baron Islington, the Governor of the Dominion of New Zealand,

in pursuance and exercise of the Dominion of New Zearand, in pursuance and exercise of the powers conferred by section twelve of the Scenery Preservation Amendment Act, 1910, do hereby proclaim and declare that the land described in the Schedule hereto shall, from and after the date hereof, be a scenic reserve under the Scenery Preservation Act, 1908, and its amendments.

SCHEDULE.

SCHEDULE. ALL that area in the Wellington Land District, containing by admeasurement 106 acres 2 roods 33 perches, more or less, being Section 2, Block X, Umutoi Survey District. Bounded towards the north-west generally by Umutoi Survey Dis-trict, 323 links; towards the south-east generally by Sec-tions 26 and 25 of said block, 3422 links, and by a river-bank reserve along the Pohangina River; and towards the south-west by Section 21A of said block, 1766.8 links: be all the aforesaid linkages more or less: as the same is delineated on the plan marked L. and S. 7188/11, deposited in the Head Office, Department of Lands and Survey, at Wellington, and thereon bordered red. thereon hordered red.

Given under the hand of His Excellency the Right Honourable John Poynder Dickson - Poynder, Baron Islington, Governor and Commander-in-Chief in and over His Majesty's Dominion of New Zealand and its Dependencies; and issued under the Seal of the said Dominion, at the Government House, at Wellington, this twenty-eighth day of November, in the year of our Lord one thousand nine hundred and twelve.

H. D. BELL, For Minister in Charge of Scenery Preservation.

GOD SAVE THE KING !

Land reserved under the Scenery Preservation Act, 1908, in the Wellington Land District.

(L.S.) ISLINGTON, Governor. A PROCLAMATION.

A PROCLAMATION. W HEREAS by the Scenery Preservation Act, 1908 Scenery Preservation Board is constituted, and it is enacted that such Board shall, when so directed by the Minister charged for the time being with the administra-tion of the said Act, inspect any lands possessing scenic or historic interest, or on which there are thermal springs, and make inquiries respecting the same, and report to the Governor; and shall from time to time recommend what lands, whether Crown or private, shall be permanently reserved as scenic, thermal, or historic reserves: And whereas the said Board was duly directed to inspect and

report on the land described in the Schedule hereunder, and has recommended that the said land should be per-manently reserved for scenic purposes, and it is expedient to give effect to such recommendation : Now, therefore, I, John Poynder Dickson-Poynder, Baron Islington, the Governor of the Dominion of New Zealand in pursuance and exercise of the reward con-

Zealand, in pursuance and exercise of the powers con-tained in the said Act, do hereby proclaim and declare that the land described in the Schedule hereunder shall be a scenic reserve under the Scenery Preservation Act, 1908, and subject to the provisions thereof.

SCHEDULE.

PUAWAI SCENIC RESERVE.

ALL that area in the Wellington Land District, containing by admeasurement 25 acres 3 roods 35 perches, more or less being Section 26, Block VI, Hunua Survey District. Bounded being Section 26, Block VI, Hunna Survey District. Bounded towards the north-east and east generally by the Main Trunk Railway, by the railway service road, and by Section 21, Block VI, Hunna Survey District, 205-1 links, 1023-4 links, 1046-2 links, 276-6 links, 253-4 links, 237 links, 45-7 links, and 681 links; towards the south, south-west, and west generally by Sections 21 and 19 of said Block VI, 458-4 links, 681-2 links, 561-1 links, 1139-9 links, 509-2 links, 1231-9 links, and 145-6 links: be all the aforesaid linkages more or less: as the same is delineated on the plan marked L. and S. 78/7, deposited in the Head Office, Department of Lands and Survey, at Wellington, and thereon bordered red.

Given under the hand of His Excellency the Right Honourable John Poynder Dickson - Poynder, Baron Islington, Governor and Commander-in-Chief in and over His Majesty's Dominion of New Zealand and its Dependencies; and issued under the Seal of the said Dominion, at the Government House, at Wellington, this twenty-eighth day of November, in the year of our Lord one thousand nine hundred and twelve.

H. D. BELL, For Minister in Charge of Scenery Preservation.

GOD SAVE THE KING!

Resuming Land for a Site for a Public School in the Otago Land District.

ISLINGTON, Governor. (L.S.) A PROCLAMATION.

W HEREAS by section one hundred and forty-four of the Land Act, 1908 (hereinafter termed "the said Act"), it is, *inter alia*, enacted that the Governor in Council may by Proclamation resume possession of any land leased under Part III of the said Act, or under any corresponding Part of the Land Act, 1892, which in his opinion is required

Part of the Land Act, 1892, which in his opinion is required for any public purpose: And whereas the land described in the Schedule hereto forms part of land which is held under lease in perpetuity from His Majesty the King under Part III of the Land Act, 1892, and the Land for Settlements Act, 1894, dated the twenty-fourth day of August, one thousand eight hundred and ninety-eight :

and ninety-eight: And whereas, in the opinion of the Governor, the land mentioned in the Schedule hereto is required for a public purpose—that is to say, for a site for a public school: Now, therefore, in pursuance and exercise of the powers and authorities conferred upon me by the Land Act, 1908, and the Land for Settlements Act, 1908, and of all other powers and authorities in anywise enabling me in this be-half, I, John Poynder Dickson-Poynder, Baron Islington, the Governor of the Dominion of New Zealand, acting by and with the advice and consent of the Executive Council of the said Dominion, do hereby proclaim and declare that I hereby with the advice and consent of the Executive Council of the said Dominion, do hereby proclaim and declare that I hereby resume possession of the land mentioned in the Schedule hereto for the public purpose hereinbefore mentioned, the same being part of the land held under lease in perpetuity as

delineated on the plan marked L. and S. 1912/683, deposited in the Head Office, Department of Lands and Survey, at Wellington, and thereon bordered red.

Given under the hand of His Excellency the Right Honourable John Poynder Dickson - Poynder, Baron Islington, Governor and Commander-in-Chief in and over His Majesty's Dominion of New Zealand and its Dependencies; and issued under the Seal of the said Dominion, at the Government House, at Wellington, this twenty-ninth day of November, in the year of our Lord one thousand nine hundred and twelve.

H. D. BELL, For Minister of Lands.

Approved in Council.

J. F. ANDREWS, Clerk of the Executive Council.

GOD SAVE THE KING !

Land taken for the Purposes of a Native School in Block VII. Punakitere Survey District.

(L.S.) ISLINGTON, Governor. A PROCLAMATION.

WHEREAS the land described in the Schedule hereto

W HEREAS the land described in the Schedule hereto is required to be taken, under the Public Works Act, 1908, for a certain public work, to wit, for the purposes of a Native school in Block VII, Punakitere Survey District: And whereas all the conditions precedent required by law to be observed and performed prior to the taking of such land for the purposes hereinbefore specified have been observed and performed:

and performed: Now, therefore, I, John Poynder Dickson-Poynder, Baron Islington, the Governor of the Dominion of New Zealand, in pursuance and exercise of the powers and authorities vested in me by the Public Works Act, 1908, and of every other power and authority in anywise enabling me in this behalf, do hereby proclaim and declare that the land described in the Schedule hereto is hereby taken for the purposes of a Native school; and I do also hereby declare that this Pro-clamation shall take effect on and after the twentieth day of December one thousand nine hundred and twelve. December, one thousand nine hundred and twelve.

SCHEDULE.

Approximate Area of the Piece of Land taken.	Being Part of	Situated in Block	Situated in Survey District of	Shown on Plan	Coloured on Plan
A. R. P. 3 2 12	Maungakawa- kawa Block (16382, blue)	VII	Punakitere	P.W.D. 32288	Red border.

In the Auckland Land District; as the same is more parabove mentioned, and deposited in the office of the Minister of Public Works, at Wellington, in the Wellington Pro-vincial District.

Given under the hand of His Excellency the Right Honourable John Poynder Dickson - Poynder, Baron Islington, Governor and Commander-in-Chief in and over His Majesty's Dominion of New Zealand and its Dependencies; and issued under the Seal of the said Dominion, at the Government House, at Wellington, this thirtieth day of November, in the year of our Lord one thousand nine hundred and twelve.

W. FRASER, Minister of Public Works.

GOD SAVE THE KING !

Land taken for the Purposes of an Experimental Farm at Mamaku, in Blocks XIII and XIV, Rotorua Survey District.

ISLINGTON, Governor. (L.S.) A PROCLAMATION.

WHEREAS the land described in the Schedule hereto is required to be taken, under the Public Works Act, 1908, for the purposes of an experimental farm at Mamaku, in Blocks XIII and XIV, Rotorua Survey District :

And whereas an agreement has been entered into, in terms of section twenty-seven of the said Act, to take such land for the purposes of the said experimental farm : And whereas a plan has been prepared, and the Minister has recommended the Governor to issue a Proclamation taking the land as required by the said Act : Now, therefore, I, John Poynder Dickson-Poynder, Baron Islington, the Governor of the Dominion of New Zealand, in pursuance and exercise of the powers and authorities vested in me by the Public Works Act, 1908, and of every other power and authority in anywise enabling authorities vested in me by the Public Works Act, 1908, and of every other power and authority in anywise enabling me in this behalf, and being satisfied of the sufficiency of the agreement hereinbefore referred to, do hereby proclaim and declare that the land described in the Schedule hereto is hereby taken for the purposes of the said experimental farm; and I do also hereby declare that this Proclamation shall take effect on and after the twenty-first day of Decem-here one they and nine hundred and twelve ber, one thousand nine hundred and twelve.

SCHEDULE

Approximate	Area of the Piece of	LARIO GAKED.	Being	Situated in Blocks	Situated in the Survey District of	Shown on Plan	Coloured on Plan
а. 305	к. 0	Р. 0	Section 14 and W. portion Section 7 (13050, blue)	XIII & XIV	Rotorua •	P.W.D. 32342	Edged green.

In the Auckland Land District; as the same is more particularly delineated on the plan marked and coloured as above mentioned, and deposited in the office of the Minister of Public Works, at Wellington, in the Wellington Pro-vincial District.

Given under the hand of His Excellency the Right Honourable John Poynder Dickson - Poynder, Baron Islington, Governor and Commander-in-Chief in and over His Majesty's Dominion of New Zealand and its Dependencies; and issued under the Seal of the said Dominion, at the Government House, at Wellington, this twenty-ninth day of November, in the year of our Lord one thousand nine hundred and twelve.

W. FRASER, Minister of Public Works.

GOD SAVE THE KING !

Land taken for the Purposes of a Road in Block V, Kaiteriteri Surrey District.

ISLINGTON, Governer. (L.S.) A PROCLAMATION.

W HEREAS the land described in the Schedule hereto is required to be taken, under the Public Works Act, 1908, for the purposes of a road in Block V, Kaiteriteri

Act, 1908, for the purposes of a road in Block V, Kaiteriteri Survey District: And whereas all the conditions precedent required by law to be observed and performed prior to the taking of such land for the purposes hereinbefore specified have been observed and performed: Now, therefore, I, John Poynder Dickson-Poynder, Baron Islington, the Governor of the Dominion of New Zealand, in pursuance and exercise of the powers and authorities vested in me by the Public Works Act, 1908, and of every other power and authority in anywise enabling me in this behalf, do hereoy proclaim and declare that on and after the twentieth day of December. one thousand nine hundred and twelve, the land described in the Schedule hereto is hereby taken for the purposes of the said road.

SCHEDULE.

Approximate Area of the Piece of Land taken.	Beiug Portion of Section	Situated in Block	Situated in Survey District of	Shown on Plan	Coloured on Plan		
A. R. P. 0 2 8.6	118, N.R., Motu- eka Original	v	Kaiteriteri	P.W.D. 32254	Pink.		

In the Nelson Land District; as the same is more | particularly delineated on the plan marked and coloured as above mentioned, and deposited in the office of the Minister of Public Works, at Wellington, in the Wellington Provincial District.

Given under the hand of His Excellency the Right Honourable John Poynder Dickson Poynder, Baron Islington, Governor and Commander-in Chief in and over His Majesty's Dominion of New Zealand and its Dependencies; and issued under the Seal of the said Dominion, at the Government House, at Wellington, this thirtieth day of November, in the year of our Lord one thousand nine hundred and twelve.

W. FRASER, Minister of Public Works.

GOD SAVE THE KING !

Stopping a Government Road in Block IV, Newcastle Survey District.

ISLINGTON, Governor. (L.S.) A PROCLAMATION.

WHEREAS by paragraph (c) of section one hundred and thirty-three of the Public Works Act, 1908, it is enacted that the Governor may, by Proclamation publicly notified, stop or alter the course of any Government road or

any part thereof: And whereas the Government road described in the Schedule hereto is no longer required for the purposes of a road :

Now, therefore, I, John Poynder Dickson-Poynder, Baron Islington, the Governor of the Dominion of New Zealand, in pursuance and exercise of the Dominion of New Zealand, and of all other powers in anywise enabling me in this behalf, do hereby proclaim as stopped the road in Newcastle Survey district described in the Schedule hereto.

SCHEDULE.

Approximate Area of the Piece of Road stopped	Adjoining or passing through Section	Situated in Block	Situated in Survey District of	Shown on Plan	Coloured on Plan
A. B. P. 2 1 4	3, Pepepe Parish (16742, blue)	IV	Newcastle	P.W.D. 32538	Green.

In the Auckland Land District; as the same is more particularly delineated on the plan marked and coloured as above mentioned, and deposited in the office of the Minister of Public Works, at Wellington, in the Wellington Provincial District.

Given under the hand of His Excellency the Right Honourable John Poynder Dickson-Poynder, Baron Isl'ngton, Governor and Commander-in-Chief in and over His Majesty's Dominion of New Zealand and its Dependencies; and issued under the Seal of the said Dominion, at the Government House, at Wellington, this thirtieth day of November, in the year of our Lord one thousand nine hundred and twelve.

W. FRASER, Minister of Public Works.

GOD SAVE THE KING !

Stopping a Government Road in Block II, Tapapa Survey District.

ISLINGTON, Governor. (L.S.)

A PROCLAMATION.

. W HEREAS by paragraph (c) of section one hundred and thirty-three of the Public Works Act, 1908, it is enacted that the Governor may, by Proclamation publicly notified, stop or alter the course of any Government road or any part thereof: And whereas the Government road described in the

Schedule hereto is no longer required for the purposes of a road :

Now, therefore, I, John Poynder Dickson-Poynder, Baron Islington, the Governor of the Dominion of New Zealand, in pursuance and exercise of the above-in-part-recited Act, and of all other powers in anywise enabling me in

this behalf, do hereby proclaim as stopped the road in Tapapa Survey District described in the Schedule hereto.

SCHEDULE. Approximate Area of the Piece of Road stopped. a. ø Situated Situated Block Adjoining in Survey District Shown Plan or passing through on Plan of 2 R. P. 0 3 0 Blocks IX and II Тарара . P.W.D. Green X. Matamata 32655 Township (16757, blue)

In the Auckland Land District; as the same is more particularly delineated on the plan marked and coloured as above mentioned, and deposited in the office of the Minister of Public Works, at Wellington, in the Wellington Provincial District.

Given under the hand of His Excellency the Right Honourable John Poynder Dickson - Poynder, Baron Islington, Governor and Commander-in-Chief in and over His Majesty's Dominion of New Zealand and its Dependencies; and issued under the Seal of the said Dominion, at the Government House, at Wellington, this twenty-ninth day of November, in the year of our Lord one thousand nine hundred and twelve.

W. FRASER, Minister of Public Works.

GOD SAVE THE KING !

Stopping a Government Road in Block I, Rock and Pillar Survey District.

ISLINGTON, Governor. (L.S.) A PROCLAMATION.

WHEREAS by paragraph (c) of section one hundred and thirty-three of the Public Works Act, 1908, it is enacted that the Governor may, by Proclamation pub-licly notified, stop or alter the course of any Government road or any part thereof: And whereas the Government road described in the Schedule hereto is no longer required for the purposes of a word.

road :

Now, therefore, I, John Poynder Dickson-Poynder, Baron Islington, the Governor of the Dominion of New Zealand, in pursuance and in exercise of the above-in-part-recited Act, and of all other powers in anywise enabling me in this behalf, do hereby proclaim as stopped the road in Rock and Pillar Survey District described in the Schedule hereto.

SCHEDULE

	SONEDONE.							
Approximate Area of the Piece of Road stopped.	Adjoining or passing through	Situated in Block	Situated in Survey District of	Shown on Plan	Coloured on Plan			
A. R. P. 5 138	Part of Sections 19 and 20	I	Rock and Pillar	P.W.D. 32703	Green.			

In the Otago Land District; as the same is more par-tucularly delineated on the plan marked and coloured as above mentioned, and deposited in the office of the Minister of Public Works, at Wellington, in the Wellington Pro-vincial District Provincial District.

Given under the hand of His Excellency the Right Honourable John Poynder Dickson - Poynder, Baron Islington, Governor and Commander-in-Chief in and over His Majesty's Dominion of New Zealand and its Dependencies; and issued under the Seal of the said Dominion, at the Government House, at Wellington, this twenty-ninth day of November, in the year of our Lord one thousand nine hundred and twelve.

W. FRASER, Minister of Public Works.

GOD SAVE THE KING!

1

10 - 10 10 - 10 10 - 10 - 10

Amended Regulation under the Municipal Corporations Act, 1908.

ISLINGTON, Governor. ORDER IN COUNCIL.

At the Government Buildings, at Wellington, this twenty-sixth day of November, 1912.

Present :

THE HONOURABLE J. ALLEN PRESIDING IN COUNCIL. In pursuance and exercise of the power and authority con-ferred upon him by the Municipal Corporations Act, 1908, and the Acts amending the same, His Excellency the Governor of the Dominion of New Zealand, acting by and with the advice and consent of the Executive Council of the said Dominion, doth hereby revoke clause (2) of Regulation No. 36 of the regulations made under the said Acts on the fifteenth day of February, one thousand nine hundred and eleven. and in lieu thereof doth hereby make the following provision; and doth hereby declare that the same shall be read as part of the said regulations made on the fifteenth day of February, one thousand nine hundred and eleven. with the advice and consent of the Executive Council of the

REGULATION.

REGULATION. 36. (2.) Notwithstanding anything to the contrary in sub-clause (1) of this regulation, where the publication of the balance-sheet of any borough and the report of the Audit Office thereon would entail considerable expense, the Go-vernor may, by Warrant under his hand, prescribe that such balance-sheet and report shall be deemed to be duly pub-lished if a notice is published at least four times in one or more newspapers circulating in that borough, stating that the annual balance-sheet of the borough and the report of the Audit Office thereon will be open for inspection at the office of the Town Clerk of the borough during specified hours and for a specified period not being less than thirty days, and that copies of such balance-sheet and report may be obtained on application; and if the provisions of that Warrant are duly observed, the balance-sheet and report therein referred to shall be deemed to be duly published.

J. F. ANDREWS, Clerk of the Executive Council.

Amending Terms and Conditions of Lease of Lands in Mataroa Village Settlement.

ISLINGTON, Governor. ORDER IN COUNCIL.

At the Government Buildings, at Wellington, this twenty-sixth day of November, 1912. Present :

THE HONOURABLE J. ALLEN PRESIDING IN COUNCIL.

WHEREAS by an Order in Council issued on the twenty-

THE HONOBRABLE J. ALLEN PRESIDING IN COUNCL. WHEREAS by an Order in Council issued on the twenty-seventh day of March, one thousand nine hundred and two, under the authority of section one hundred and sixty-nine of the Land Act, 1892, fixing the terms and con-ditions of lease upon which lands in Mataroa Village Settle-ment should be disposed of, it was provided that no married woman shall be eligible as a selector, and that no lessee shall hold more than one allotment in the said village settlement : And whereas it is expedient, subject to the approval of the Wellington Land Board, to allow married women to select land, and also to allow lessees to hold two allotments in the Mataroa Village Settlement aforesaid : Now, therefore, His Excellency the Governor, in pursuance of all powers and authorities enabling him in that behalf, and by and with the advice and consent of the Executive Council of the Dominion of New Zealand, doth hereby revoke the Order in Council aforesaid in so far as it provides that no married woman shall become a selector and that no lessee shall hold more than one allotment in the Mataroa Village Settlement; and doth by this present Order declare that, on and after the date hereof, any married woman may, subject to the approval of the Wellington Land Board, select land in the said Mataroa Village Settlement, and that any settler may apply for and acquire two allotments in the said village settle-ment. J. F. ANDREWS. ment.

J. F. ANDREWS, Clerk of the Executive Council.

Fixing Sittings of Court of Appeal.

ISLINGTON, Governor.

ORDER IN COUNCIL.

At the Government Buildings, at Wellington, this twenty-sixth day of November, 1912.

Present :

THE HONOURABLE J. ALLEN PRESIDING IN COUNCIL. WHEREAS by the Judicature Act, 1908, it is enacted that the Court of Appeal shall hold its sittings at such times and places as shall from time to time be fixed by

the Governor in Council, and proclaimed in the Government Gazette twenty-one days at least before the times so fixed respectively:

Now, therefore, His Excellency the Governor of the Do-minion of New Zealand, acting by and with the advice and consent of the Executive Council of the said Dominion, doth hereby fix that sittings of the Court of Appeal of New Zealand shall be held within the Supreme Court House, in the City of Wellington, upon the following days, at eleven o'clock in the forenoon :

Monday, the thirty-first day of March, one thousand nine hundred and thirteen.

hundred and thirteen. Monday, the twenty-ninth day of September, one thou-sand nine hundred and thirteen.

J. F. ANDREWS, Clerk of the Executive Council.

Recreation Reserve in Wellington Land District brought under Part II of the Public Reserves and Domains under Part Act, 1908.

ISLINGTON, Governor. ORDER IN COUNCIL.

At the Government Buildings, at Wellington, this twenty-sixth day of November, 1912.

Present :

THE HONOURABLE J. ALLEN PRESIDING IN COUNCIL. BY virtue of the powers and authorities vested in me by the twenty-sixth section of the Public Reserves and Domains Act, 1908, I, John Poynder Dickson-Poynder, Baron Islington, the Governor of the Dominion of New Zealand, by and with the advice and consent of the Execu-tive Council of the said Dominion, do hereby order and declare that the reserve for recreation in the Wellington Land District described in the Schedule hereto shall be and the same is hereby brought under the operation of and and the same is bereby brought under the operation of and declared to be subject to the provisions of Part II of the said Act; and such reserve shall hereafter be known as Gonville Domain, and be managed, administered, and dealt

SCHEDULE.

with as a public domain.

GONVILLE DOMAIN.

ALL that area in the Wellington Land District, containing by admeasurement 10 acres and 0.8 perch, being parts of Lots 6 and 7, Block II, on deposited plan No. 937, and part of Lot 8, right bank of Wanganui River, and being all the land com-prised in certificates of title, Vol. 132, folio 80; Vol. 137, folio 104; Vol. 138, folio 38; and Vol. 146, folio 117, Wel-lington lington.

J. F. ANDREWS, Clerk of the Executive Council.

Regulations under the Land Agents Act, 1912.

ROBERT STOUT, Administrator of the Government. ORDER IN COUNCIL.

At the Government House, at Wellington, this third day of December, 1912. Present :

HIS EXCELLENCY THE ADMINISTRATOR OF THE GOVERNMENT in Council.

W HEREAS by section seventeen of the Land Agents Act, 1912 (hereinafter referred to as "the said Act"), it is enacted that the Governor may from time to time by Order in Council make regulations prescribing such forms as are required for the carrying-out of the said Act, and generally for any purpose necessary for giving effect to the provisions of the said Act: And whereas it is expedient to make such regulationes accordingly.

to make such regulations accordingly: Now, therefore, in pursuance and exercise of the powers conferred upon him by the said Act, His Excellency the Administrator of the Government of the Dominion of New Zealand, acting by and with the advice and consent of the Executive Council of the said Dominion, doth hereby make the regulations hereinafter set forth, and doth hereby declare that the said regulations shall come into force on the first day of January, one thousand nine hundred and thirteen (being the date of the commencement of the said Act).

REGULATIONS.

1. EVERY application for a license under the said Act shall be in the form No. 1 in the Schedule hereto.

2. Every license to carry on business as a land agent, issued under the said Act, shall be in the form No. 2 in the Schedule hereto.

3. The applicant shall, before any such license is issued to him, pay into Court the sum of £5, and the Clerk of the Court shall forthwith pay the same into the Public Account, and forward the bank-receipt therefor to the Under-Secretary of the Department of Internal Affairs at Wellington.

4. In addition to the notice required to be sent to the Minister of Internal Affairs in pursuance of subsection (2) of section 5 of the said Act, the Clerk of the Court shall, within and refused, notify the said Minister of that fact, and shall in such notification state whether the refusal to issue a license

in such notification state whether the refusal to issue a license was based upon any informality in the proceedings or not. 5. Every application for the approval by the Court of the proposed transfered, in the form No. 3 in the Schedule hereto, and every such application shall have indorsed thereon the written consent of the licensee, or of his executor, ad-ministrator, or assignee in bankruptcy, as the case may be. 6. If the Court approves of the said transfer, it shall indorse its approval on the license, in the form No. 4 in the Schedule hereto.

hereto

7. (1.) All moneys paid into the Public Account under these regulations shall, in the first place, be credited to the vote of the Department of Internal Affairs.
(2.) The Under-Secretary of the said Department shall from time to time cause to be deducted from the amounts so

received the expenses incurred in respect of licenses, and shall cause the balance to be paid in the manner prescribed by section 16 of the said Act.

by section 16 of the said Act. (3.) The amounts so deducted shall thereupon be trans-ferred to the vote to which Magistrate's Court fees are credited. 8. The obligee of every fidelity bond lodged pursuant to the said Act shall be His Majesty the King. The condition of every such bond shall be that if the land agent shall fail to duly and punctually apply all moneys received by him in respect of any sale of land in the manner required by section 8 of the said Act, or if the land agent shall fail to pay any moneys so received immediately after the received thereof any moneys so received immediately after the receipt thereof into a trust account, then the obligation of the obligors shall have full force and effect.

SCHEDULE. Form No. 1.

Application for License under the Land Agents Act, 1912. New Zealand.

In the Magistrate's Court at

In the matter of the Land Agents Act, 1912; and in the for a license under the said Act.

In pursuance of the provisions of the above-mentioned Act, I, [Name in full, and address], hereby make application on my own behalf [or on behalf of the firm of _____, of which If yown benan for on benan of the nrm of the of a land agent.

of a land agent. My principal place of business is [State full particulars as to location of place of business]. A fidelity bond for £500 from [Name of insurance company or other sureties] is hereto annexed, marked "B," and testi-monials as to my character are hereto annexed, marked respectively "C," "D," "E," "F," and "G" [or as the case may be], and signed respectively by—

1. [Name, address, and occupation of person signing testimonial.]

2. [Ditto.] 3. [Ditto.]				
4. [Ditto.] 5. [Ditto.] Dated at	this	day of	, 19	
		[Signature of	of applicant.]	

Form No. 2.

License to carry on Business as Land Agent, issued under the Land Agents Act, 1912. No. New Zealand.

In the Magistrate's Court at

In the magnetize's court at In pursuance of the provisions of the above-mentioned Act [Name in full, and address] is hereby licensed to carry on business as a land agent in any part of New Zealand on his own behalf [or on behalf of (Name of firm or company, as the case may be)] from the day of , 19 (being the date of the issue of this license) until the date of

the first ordinary sitting of this Court after the 31st day of December, 19 , or until this license is sconer cancelled. Given under my hand and the seal of the Court, at \mathbf{this}

, 19 day of Stipendiary Magistrate [or Clerk of the Court].

For n No. 3.

In the Magistrate's Court at

New Zealand.

In the matter of the Land Agents Act, 1912; and in the matter of an application for the transfer of a license under the said Act from [Name in full and address of licensee] to [Name in full and address of proposed transferee].

jeree]. IN pursuance of the provisions of the said Act, I, [Name in *jull, and address*], hereby make application on my own behalf [or on behalf of the firm of ______, of which I am a member; or on behalf of (Name of registered company), whose written authority authorizing me to apply for and hold a license under the said Act on its behalf is hereto annexed, marked "A"] for the approval by this Court of the transfer to me of the License No. ______, issued under the said Act by the Magistrate's Court at ______, on the _______ day of _______, 19 _, to [Name and address of licensee].

the day of , 19 , to [Name and address of licensee]. My principal place of business is [State full particulars as to location of place of business]. A fidelity bond for £500 from [Name of insurance company or other sureties] is hereto annexed, marked "B," and testi-monials as to my character are hereto annexed, marked respectively "C," "D," "E," "F," and "G" [or as the error mark bel and simped respectively by case may be], and signed respectively by-

1. [Name, address, and occupation of person signing testimonial]. 2. [Ditto.] 3. [Ditto.] 4. [Ditto.]

this

5. [Ditto.] Dated at	this	day of	, 19
		[Signature of e	applicant.]

Indorsement.

I, [Name in full], being the licensee under the license referred to in this application [or being the administrator, executor, or assignee in bankruptcy of the estate of (Name of licensee), the licensee referred to in this application], hereby consent to the transfer of the said license to [Name of proposed transferee]. , 19 this dav of

Dated at [Signature of licensee, or as the case may be.]

Form No. 4.

Approval of Transfer.

THE transfer of the within License No. , to [Name in full and address of proposed transferee] is hereby approved. Given under my hand and the seal of the Court, at day of

, 19 Stipendiary Magistrate [or Clerk of the Court].

J. F. ANDREWS, Clerk of the Executive Council.

Regulation under the New Zealand State-guaranteed Advances Act, 1909 (Advances to Local Authorities).

ISLINGTON, Governor. ORDER IN COUNCIL.

At the Government Buildings, at Wellington, this twenty-sixth day of November, 1912.

Present :

THE HONOUBABLE J. ALLEN PRESIDING IN COUNCIL.

IHE HONOURABLE J. ALLEN PRESIDING IN COUNCIL. IN pursuance and exercise of the powers and authorities vested in him by the New Zealand State-guaranteed Advances Act, 1909 (hereinafter referred to as the said Act), and of all other powers and authorities enabling him in this behalf. His Excellency the Governor of the Dominion of New Zealand, acting by and with the advice and consent of the Executive Council of the said Dominion, doth hereby make the following regulation ; and doth declare that this regula-tion shall come into force on the date of the publication thereof in the New Zealand Gazette. The following table is prescribed in addition to the tables

The following table is prescribed in addition to the tables contained in the regulations made by an Order in Council

3397

Term : $36\frac{1}{2}$ years.		Interest: 37 per cent.			
TABLE OF	HALF-YEARLY Hundred Po	INSTALMENTS UNDS OF THE			One

		Apportio	Balance		
Half-year.	Half-yearly Instalment. On Account of Interest at 3 ³ / ₅ per Cent. On Account Principal.		of Principal owing.		
lst 2nd 3rd $5th$ $6th$ $7th$ $8th$ $9th$ $10th$ $11th$ $12th$ $12th$ $12th$ $12th$ $12th$ $12th$ $12th$ $22th$ $22nd$ $22nd$ $22nd$ $22nd$ $24th$ $22nd$ $24th$ $23rd$ $31st$ $32nd$ $31st$ $32nd$ $32nd$ $32th$ $32nd$ $32th$ <tr< th=""><th>$\begin{array}{c} \pounds \ s. \ d. \ 5 \ 5 \ 5 \ 5 \ 5 \ 5 \ 5 \ 5 \ 5 \$</th><th>$\begin{array}{c} \mathrm{s.\ d.}\\ \mathrm{l}\ \mathrm{l}\ \mathrm{l}\ \mathrm{s}\ \mathrm{d}\\ \mathrm{l}\ \mathrm{l}\ \mathrm{s}\ \mathrm{l}\ \mathrm{l}\ \mathrm{l}\ \mathrm{s}\ \mathrm{l}\\ \mathrm{l}\ \mathrm{l}\ \mathrm{l}\ \mathrm{s}\ \mathrm{l}\ \mathrm{l}\ \mathrm{l}\ \mathrm{l}\ \mathrm{l}\ \mathrm{s}\ \mathrm{l}\ \mathrm{l}\ \mathrm{l}\ \mathrm{l}\ \mathrm{l}\ \mathrm{l}\ \mathrm{l}\ \mathrm{l}\ \mathrm{s}\ \mathrm{l}\ \mathrm{l}\ \mathrm{l}\ \mathrm{l}\ \mathrm{l}\ \mathrm{l}\ \mathrm{l}\ \mathrm{l}\ \mathrm{s}\ \mathrm{l}\$</th><th>$\begin{array}{c} \text{f. s. d.} \\ \text{o 12 8} \\ 0 12 11 \\ 0 13 2 \\ 0 13 5 \\ 0 13 12 \\ 0 13 5 \\ 0 13 11 \\ 0 14 3 \\ 0 14 3 \\ 0 14 3 \\ 0 14 3 \\ 0 14 3 \\ 0 14 3 \\ 0 14 3 \\ 0 15 1 \\ 0 10 1 \\ 1 0 18 7 \\ 0 10 1 \\ 1 0 1 \\ 0 1 0 1 \\ 1 3 5 1 \\ 1 3 1 0 \\ 1 4 4 \\ 1 4 1 0 \\ 1 5 3 \\ 1 5 9 \\ 1 3 5 \\ 1 3 1 0 \\ 1 4 4 \\ 1 5 0 \\ 1 13 1 \\ 1 1 0 \\ 1 12 5 \\ 1 13 1 \\ 1 1 1 0 \\ 1 12 5 \\ 1 13 1 \\ 1 1 1 0 \\ 1 15 8 \\ 1 16 5 \\ 1 17 1 \\ 1 19 4 \\ 1 15 0 \\ 1 15 8 \\ 1 16 5 \\ 1 17 1 \\ 1 19 4 \\ 1 2 5 1 0 \\ 2 6 9 \\ 2 7 7 \\ 2 9 6 \\ 2 10 5 \\ \end{array}$</th><th>$\begin{array}{c} \pounds & \mathrm{s.} & \mathrm{d.} \\ 99 & 7 & 4 \\ 98 & 14 & 5 \\ 98 & 1 & 3 \\ 97 & 7 & 10 \\ 96 & 14 & 2 \\ 96 & 0 & 3 \\ 95 & 6 & 0 \\ 94 & 11 & 6 \\ 93 & 16 & 9 \\ 93 & 16 & 8 \\ 90 & 14 & 9 \\ 89 & 18 & 6 \\ 89 & 1 & 11 \\ 88 & 5 & 0 \\ 87 & 7 & 9 \\ 86 & 10 & 2 \\ 85 & 12 & 3 \\ 84 & 14 & 0 \\ 83 & 15 & 5 \\ 82 & 16 & 6 \\ 81 & 17 & 2 \\ 80 & 17 & 5 \\ 78 & 16 & 11 \\ 77 & 16 & 1 \\ 77 & 16$</th></tr<>	$ \begin{array}{c} \pounds \ s. \ d. \ 5 \ 5 \ 5 \ 5 \ 5 \ 5 \ 5 \ 5 \ 5 \ $	$\begin{array}{c} \mathrm{s.\ d.}\\ \mathrm{l}\ \mathrm{l}\ \mathrm{l}\ \mathrm{s}\ \mathrm{d}\\ \mathrm{l}\ \mathrm{l}\ \mathrm{s}\ \mathrm{l}\ \mathrm{l}\ \mathrm{l}\ \mathrm{s}\ \mathrm{l}\\ \mathrm{l}\ \mathrm{l}\ \mathrm{l}\ \mathrm{s}\ \mathrm{l}\ \mathrm{l}\ \mathrm{l}\ \mathrm{l}\ \mathrm{l}\ \mathrm{s}\ \mathrm{l}\ \mathrm{l}\ \mathrm{l}\ \mathrm{l}\ \mathrm{l}\ \mathrm{l}\ \mathrm{l}\ \mathrm{l}\ \mathrm{s}\ \mathrm{l}\ \mathrm{l}\ \mathrm{l}\ \mathrm{l}\ \mathrm{l}\ \mathrm{l}\ \mathrm{l}\ \mathrm{l}\ \mathrm{s}\ \mathrm{l}\ $	$\begin{array}{c} \text{f. s. d.} \\ \text{o 12 8} \\ 0 12 11 \\ 0 13 2 \\ 0 13 5 \\ 0 13 12 \\ 0 13 5 \\ 0 13 11 \\ 0 14 3 \\ 0 14 3 \\ 0 14 3 \\ 0 14 3 \\ 0 14 3 \\ 0 14 3 \\ 0 14 3 \\ 0 15 1 \\ 0 10 1 \\ 1 0 18 7 \\ 0 10 1 \\ 1 0 1 \\ 0 1 0 1 \\ 1 3 5 1 \\ 1 3 1 0 \\ 1 4 4 \\ 1 4 1 0 \\ 1 5 3 \\ 1 5 9 \\ 1 3 5 \\ 1 3 1 0 \\ 1 4 4 \\ 1 5 0 \\ 1 13 1 \\ 1 1 0 \\ 1 12 5 \\ 1 13 1 \\ 1 1 1 0 \\ 1 12 5 \\ 1 13 1 \\ 1 1 1 0 \\ 1 15 8 \\ 1 16 5 \\ 1 17 1 \\ 1 19 4 \\ 1 15 0 \\ 1 15 8 \\ 1 16 5 \\ 1 17 1 \\ 1 19 4 \\ 1 2 5 1 0 \\ 2 6 9 \\ 2 7 7 \\ 2 9 6 \\ 2 10 5 \\ \end{array}$	$ \begin{array}{c} \pounds & \mathrm{s.} & \mathrm{d.} \\ 99 & 7 & 4 \\ 98 & 14 & 5 \\ 98 & 1 & 3 \\ 97 & 7 & 10 \\ 96 & 14 & 2 \\ 96 & 0 & 3 \\ 95 & 6 & 0 \\ 94 & 11 & 6 \\ 93 & 16 & 9 \\ 93 & 16 & 8 \\ 90 & 14 & 9 \\ 89 & 18 & 6 \\ 89 & 1 & 11 \\ 88 & 5 & 0 \\ 87 & 7 & 9 \\ 86 & 10 & 2 \\ 85 & 12 & 3 \\ 84 & 14 & 0 \\ 83 & 15 & 5 \\ 82 & 16 & 6 \\ 81 & 17 & 2 \\ 80 & 17 & 5 \\ 78 & 16 & 11 \\ 77 & 16 & 1 \\ 77 & 16$	

J. F. ANDREWS.

Clerk of the Executive Council.

dated the second day of February, one thousand nine hundred Regulation under the New Zealand State-guaranteed Advances Act, 1909 (Advances to Local Authorities).

ISLINGTON, Governor.

ORDER IN COUNCIL.

At the Government Buildings, at Wellington, this twenty sixth day of November, 1912.

Present :

THE HONOURABLE J. ALLEN PRESIDING IN COUNCIL.

In How Friend and E. S. ALEX FRESHING IN CONCL. IN pursuance and exercise of the powers and authorities vested in him by the New Zealand State-guaranteed Advances Act, 1909, and of all other powers and authorities enabling him in this behalf, His Excellency the Governor of the Dominion of New Zealand, acting by and with the advice and consent of the Executive Council of the said Dominion, doth hereby make the following regulation; and doth declare that this regulation shall come into force on the date of the publication thereof in the New Zealand Gazette publication thereof in the New Zealand Gazette.

REGULATION.

THE resolution to be passed by a local authority as provided by subsection (1) of section 3 of the New Zealand State-guaranteed Advances Amendment Act, 1912, shall be in the following form, or as near thereto as the circumstances will permit :-

permit :--Whereas the [Name of local authority] has been authorized by the ratepayers to borrow [Amount of loan] for the purpose of [State purpose], and the New Zealand State-guaranteed Advances Board has provisionally approved [or finally granted] the application for such loan at the rate of \pounds per centum per annum: And whereas the New Zealand State-guaranteed Advances Office Superintendent is unable to advance such loan [or part of such loan], namely, \pounds , at the said rate of interest, but can advance the same at the rate of \pounds per centum per annum: Now, in pursuance

at the said rate of interest, but can advance the same at the rate of \pounds per centum per annum: Now, in pursuance and exercise of the powers vested in it in that behalf by the Local Bodies' Loans Act, 1908, and section 4 of the Local Bodies' Loans Amendment Act, 1910, the [Name of local authority] hereby resolves that for the purpose of providing moneys sufficient to cover the increased payments in respect of such loan [or such part of such loan], namely, \pounds , the said [Name of local authority] hereby makes and levies a special rate of [State amount in the pound] upon the rateable value of all rateable property of the [Name of district or special-rating area], comprising [Name the district—e.g., the whole of the County of ; or, in the case of a special-rating area, name the ward, riding, or other statutory subdivision whole of the County of ; or, in the case of a special-rating area, name the ward, riding, or other statutory subdivision comprising the same; or, if not such a subdivision, des_ribe by its boundaries, and state the numbers of the sections and block comprising the same, and name of survey district. If the special-rating area has no specific name, refer to it as "special-rating area"]; and that such special rate shall be an annual-recurring rate during the currency of such [or such part of such] loan, and be payable half-yearly on the day of and the day of [or every year during the currency of such [or such part of such] loan, the day of [or such part of such] lin such [or every year during the currency of [or such] lin such [or such] day of ency

every year during the currency of such [or such part of such] loan, being a period of [*State number*] years, or until such [or such part of such] loan is fully paid off.

J. F. ANDREWS, Clerk of he Executive Council.

Bringing certain Provisions of the Mining Act into Force within certain Parts of New Zealand.

ISLINGTON, Governor. ORDER IN COUNCIL.

At the Government Buildings, at Wellington, this twenty-ninth day of November, 1912.

Present :

THE HONOURABLE W. H. HERRIES PRESIDING IN COUNCIL. WHEREAS by section two of the Mining Amendment Act, 1911, it is provided that the Governor, by Order in Council, may from time to time declare that any of the provisions of the Mining Act, 1908, shall apply to prospect-ing and mining for and the storage of petroleum and other mineral oils and of natural gas, and also define the districts within which any such Order in Council shall take effect : Now. therefore, in pursuance and exercise of the powers

Now, therefore, in pursuance and exercise of the powers and authorities conferred on him by the said Act, His Excel-lency the Governor of the Dominion of New Zealand, acting by and with the advice and consent of the Executive Council of the said Dominion, doth hereby declare that the provisions of the Mining Act, 1908, set out in the First Schedule hereto shall apply to prospecting and mining for and the storage of

petroleum and other mineral oils and of natural gas within the districts described in the Second Schedule hereto.

FIRST SCHEDULE.

THE Mining Act, 1908.—Part II : Section 11, subsection (a); sections 76 to 85, both inclusive; and section 165. Part V : Sections 261 to 276, both inclusive. Regulations under Mining Act, 1908.—Nos. 1, 33, 91, 102,

147 to 150 (both inclusive).

SECOND SCHEDULE.

ALL that area in the Wellington Land District contained in the Survey District of Mangaone.

J. F. ANDREWS, Clerk of the Executive Council.

Fixing Fees for the Preparation of Documents issued under the Government Railways Act, 1908, and any Amendments thereof.

ISLINGTON, Governor.

ORDER IN COUNCIL.

At the Government Buildings, at Wellington, this twenty-ninth day of November, 1912.

Present :

THE HONOURABLE W. H. HERRIES PRESIDING IN COUNCIL.

THE HONOURABLE W. H. HERRIES PRESIDING IN COUNCIL. IN pursuance and exercise of the powers conferred by section five of the Government Railways Amend-ment Act, 1910 (No. 2), and of all other powers and autho-rities him enabling in that behalf, His Excellency the Governor of the Dominion of New Zealand, acting by and with the advice and consent of the Executive Council of the said Dominion, doth hereby fix the fees set out in the Schedule hereto for the preparation of Proclama-tions, Orders in Council, deeds, leases, agreements, assignments, and for indorsing consents on mortgages, assignments, or subleases, and for preparing or consent-ing to any other document of a like nature.

SCHEDULE.

SCHEDULE.			
Description of Document		Fee	
1. For Proclamations or Orders in Council	£	s.	d.
making over land to local bodies (if issued			
at the request of such bodies), in addition			
to cost of plans and survey if required	2	0	0
2. For private siding agreements, inclusive of			
cost of plan	2	0	0
3. For agreements or deeds of easement,-			
	1	0	0
(b.) In other cases	1	10	0
4. For deeds of lease,—			
(a.) For leases having an annual rental			
of over £30	1	10	0
(b.) For leases having an annual rental of over £10 and up to £30	_		•
of over £10 and up to $£30$	1	0	0
(c.) For leases having an annual rental			~
of £10 or under		10	0
5. For consent of Minister to assignments, trans-			
fers, extensions of leases or rights, mort-			~
gages, subleases, and the like	0	10	0
6. For letters granting occupation of railway	•	-	~
dwellings on weekly or monthly tenancy	U	Ð	0
7. For letters granting right to graze sheep in		NT:	
railway plantations		Ni	ι.
8. For temporary concessions or occupations			
granted by letter and not otherwise speci-	•	10	٥
		10	0
J. F. ANDREWS			
Clerk of the Executive C	loui	acil	•

Declaring Portion of the Gisborne to Wairoa via Te Arai Valley Road, in the Cook County, to be a County Road.

ISLINGTON, Governor.

ORDER IN COUNCIL.

At the Government Buildings, at Wellington, this twenty-ninth day of November, 1912.

Present :

THE HONOURABLE W. H. HERRIES PRESIDING IN COUNCIL. IN pursuance and exercise of the powers vested in him by the Public Works Act, 1908, and of all other powers in anywise enabling him in this behalf, His Excellency the Governor of the Dominion of New Zealand, acting by and

with the advice and consent of the Executive Council of the said Dominion, doth hereby order and declare that the portion of the road described in the Schedule hereto shall, on and after the date of this Order in Council, become a county road.

SCHEDULE

ALL that portion of road in the Hawke's Bay Land District, Cook County, known as the Gisborne to Wairoa via Te Arai Valley Road, commencing at its junction with the Te Arai Valley Road near the north-eastern corner of Tapoto N.R. in Block XI, Patutahi Survey District, and extending in a westerly direction through the Tapoto Native Reserve and part of Waimata Native Reserve, situated in Block XI, Patupart of Waimata Native Reserve, situated in Block XI, Fut-tahi Survey District, to the first crossing of the Waimata Stream, being a distance of 1 mile 30 chains, more or less; as the said portion of road is more particularly delineated on the plan marked P.W.D. 32707, deposited in the office of the Minister of Public Works, at Wellington, in the Wellington Provincial District, and thereon coloured red.

J. F. ANDREWS, Clerk of the Executive Council.

Declaring Road in Kumeti Block, Dannevirke County, to be a County Road.

ISLINGTON, Governor. ORDER IN COUNCIL.

At the Government Buildings, at Wellington, this twenty-ninth day of November, 1912.

Present :

THE HONOURABLE W. H. HERRIES PRESIDING IN COUNCIL. The HOROCRABLE W. H. HERRIES PRESIDING IN COUNCIL. The Public Works Act, 1908, and of all other powers in anywise enabling him in this behalf, His Excellency the Governor of the Dominion of New Zealand, acting by and with the advice and consent of the Executive Council of the said Dominion, doth hereby order and declare that the road described in the Schedule hereto shall, on and after the date of this Dorder in Council hereto a county road of this Order in Council, become a county road.

SCHEDULE.

ALL that road in the Hawke's Bay Land District, Dannevirke ALL that road in the Hawke's Bay Land District, Dannevirke County, known as road in Kumeti Block, commencing at its junction with the Otamaraho Road at the south-eastern corner of Section 50, Block I, Tahoraite Survey District, and running in a north-westerly direction generally along the north-eastern side of Sections 50, 49, and 48 to the south-eastern boundary of Section 9, all in Block I, Tahoraite Sur-vey District, being a distance of about 1 mile 10 chains, more or less; as the said road is more particularly delineated on the plan marked P.W.D. 32743, deposited in the office of the Minister of Public Works, at Wellington, in the Wellington Provincial District, and thereon coloured red.

J. F. ANDREWS, Clerk of the Executive Council.

Declaring Portion of Kumeti Road, in the Dannevirke County, to be a County Road.

ISLINGTON, Governor.

ORDER IN COUNCIL.

At the Government Buildings, at Wellington, this twenty-ninth day of November, 1912.

Present :

THE HONOURABLE W. H. HERRIES PRESIDING IN COUNCIL. N pursuance and exercise of the powers vested in him by I he Public Works Act, 1908, and of all other powers in anywise enabling him in this behalf, His Excellency the Governor of the Dominion of New Zealand, acting by and with the advice and consent of the Executive Council of the said Dominion, doth hereby order and declare that the portion of road described in the Schedule hereto shall, on and after the date of this Order in Council, become a county road.

SCHEDULE.

ALL that portion of road in the Hawke's Bay Land District, Dannevirke County, known as Kumeti Road, commencing at its junction with Otamaraho Road at the south-eastern corner of Section 40, Block I, Tahoraite Survey District, and running in a north-westerly direction along the south-western bound-aries of Sections 39, 12, 11, and 10, Blocks I, Tahoraite, and

XII, Norsewood Survey Districts, to the north-western boundary of the said Section 10, being a distance of 1 mile 62 chains, more or less: as the said portion of road is more particularly delineated on the plan marked P.W.D. 32742, deposited in the office of the Minister of Public Works, at Wellington, in the Wellington Provincial District, and thereon coloured red.

J. F. ANDREWS, Clerk of the Executive Council.

Declaring Cross Road, Kumeti Block, in the Dannevirke County, to be a County Road.

ISLINGTON, Governor. ORDER IN COUNCIL.

At the Government Buildings, at Wellington, this twenty-ninth day of November, 1912.

Present :

THE HONOURABLE W. H. HERRIES PRESIDING IN COUNCIL. I N pursuance and exercise of the powers vested in him by the Public Works Act, 1908, and of all other powers in anywise enabling him in this behalf, His Excellency the Governor of the Dominion of New Zealand, acting by and with the advice and consent of the Executive Council of the said Dominion, doth hereby order and declare that the por-tion of road described in the Schedule hereto shall, on and after the date of this Order in Council, become a county road.

SCHEDULE.

ALL that portion of road in the Hawke's Bay Land District, Dannevirke County, known as Cross Road, Kumeti Block, commencing at its junction with the Kumeti Road on the north-western boundary of Section 10, Block XII, Norsewood Survey District, and proceeding thence in a north-easterly direction along the south-eastern boundary of Sections 7 and 6, Block XII, Norsewood Survey District, to the southern-most corner of Section 5, Block XII, Norsewood Survey District, being a distance of 1 mile 13 chains, more or less; District, being a distance of 1 mile 13 chains, more or less; as the said road is more particularly delineated on the plan marked P.W.D. 32741, deposited in the office of the Minister of Public Works, at Wellington, in the Wellington Provincial District, and thereon coloured red.

J. F. ANDREWS, Clerk of the Executive Council.

Incorporating the Glencairn Land-settlement Association.

ISLINGTON, Governor. ORDER IN COUNCIL.

At the Government Buildings, at Wellington, this twenty-ninth day of November, 1912.

Present :

THE HONOURABLE W. H. HERRIES PRESIDING IN COUNCIL.

WHEREAS by section seven of the Land Settlement Finance Act (hereinafter referred to as "the said Act³) it is provided that, as soon as possible after the complete execution of any agreement under the said Act, application in the prescribed form shall be made to the Governor by or on behalf of the purchasers for an Order in Council confirming the agreement in pursuance of the said Act: And whereas by sections eight and nine of the said Act it is further provided that upon receipt of such application the Minister of Finance shall refer the same, together with the agreement, to the Board of Land Purchase Commissioners for its report thereon, and if the Board reports that the agreement is fit and proper to be so confirmed the Governor may, if he thinks fit, by Order in Council confirm the agreement accordingly: fit, by Order in Council confirm the agreement accordingly: And whereas under the provisions of the said Act an agree-ment, bearing date the eighteenth day of June, one thousand nine hundred and twelve, has been entered into between James Bruce, vendor, of the one part, and Joseph William Windelborn (Catherine Kennedy Quin and Evelyn Stanley Quin, as tenants in common in equal shares), Arthur Henry Braithwaite, Walter Beard, Frederick William Goebel, Henry James Dawbin, Hugh Beard, William Henry Austin, William Baden Winchcombe, Arthur Findlay, and William Henry

в

Emmerson, as purchasers, of the other part, for the purchase of the land therein described, and the said purchasers therein agreed to become incorporated as the Glencairn Land-settleagreed to become incorporated as the Grencarn Landsettle-ment Association: And whereas application has been made in the prescribed form for the issue of an Order in Council confirming the said agreement: And whereas the said application, together with the said agreement, was referred to the Board of Land Purchase Commissioners for its report, and the Board has reported that no roading is required in expected the said had reput the the said agreement is for any respect of the said land, and that the said agreement is fit and proper to be so confirmed:

Now, therefore, in pursuance and exercise of the powers and authorities conferred on him by the said Act, His Ex-cellency the Governor of the Dominion of New Zealand, acting by and with the advice and consent of the Executive Council of the said Dominion, doth hereby confirm the said agreement dated the eighteenth day of June, one thousand nine hundred and twelve.

J. F. ANDREWS, Clerk of the Executive Council.

Withdrawing Land from the Operation of the Kauri-gum Industry Acts.

ISLINGTON, Governor. ORDER IN COUNCIL.

At the Government Buildings, at Wellington, this twenty-ninth day of November, 1912.

Present : THE HONOURABLE W. H. HERRIES PRESIDING IN COUNCIL.

THE HONOURABLE W. H. HERRIES PRESIDING IN COUNCIL. WHEREAS by section thirty-three of the Kauri-gum Industry Act, 1908 (hereinafter termed "the said Act"), it is enacted that the Governor may by Order in Council declare that land set apart under the said Act as a kauri-gum reserve, and which is no longer required for the purpose of gum-digging, shall be no longer subject to the said Act, and thereupon the land shall cease to be a kauri-gum reserve, and shall be dealt with by the Land Board as ordinary Crown land; provided that such Order in Council shall only be issued in pursuance of a resolution of the Land Board, supported by such independent evidence as the Governor in Council deems necessary : And whereas the Land Board of the Auckland Land District passed a resolution recommending that the por-tion of the Tatarariki No. 5 Kauri - gum Reserve described in the Schedule hereto be declared to be no longer subject to the said Act, and such resolution was duly gazetted and publicly notified in accordance with section nine of the Kauri-gum Industry Amendment Act, 1910 : And whereas no objection has been received to the said proposal :

said proposal :

said proposal: Now, therefore, I, John Poynder Dickson-Poynder, Baron Islington, the Governor of the Dominion of New Zealand, in pursuance and exercise of the power and authority conferred upon me by section thirty-three of the Kauri-gum Industry Act, 1908, and section nine of the Kauri-gum Industry Act, 1908, and section nine of the Kauri-gum Industry Amendment Act, 1910, and acting by and with the advice and consent of the Executive Council of the said Dominion, do hereby order and declare that the portion of the Tatarariki No. 5 Kauri-gum Reserve de-scribed in the Schedule hereto shall be no longer subject to the provisions of the Acts aforesaid. the provisions of the Acts aforesaid.

SCHEDULE.

SCHEDULE. ALL that area in the Auckland Land District, being portion of Allotment No. 41, Tatarariki Parish (Block X, Tokatoka Survey District), Hobson County, containing by admeasure-ment 5 acres, more or less, and being portion of Tatarariki No. 5 Kauri-gum Reserve set apart by Order in Council dated 16th February, 1905, and published in the New Zealand Gazette No. 16, of 23rd February, 1905, page 535. Bounded towards the north-east by a public road 100 links wide, 165.6 and 339.5 links; towards the south-east by a public road 100 links wide, 985.5 links; and towards the south-west and north-west by other part of Allotment No. 41, Tatarariki Parish, Tatarariki Kauri-gum Reserve No. 5, 499.7 and 1039.1 links respectively: be all the aforesaid linkages more or less: as the same is delineated on the plan marked L. 1912/554A, deposited in the Head Office, Department of Lands and Survey, at Wellington, and thereon edged red. (Auckland Plan 16601, blue.)

J. F. ANDREWS, Clerk of the Executive Courseil.

Declaring "Filariasis of Dogs" a Disease for the Purposes of the Stock Act, 1908.—Notice No. 1674.

ISLINGTON. Governor. ORDER IN COUNCIL.

At the Government Buildings, at Wellington, this thirtieth day of November, 1912.

Present : The Honourable W. H. Herries presiding in Council. THE HONOURABLE W. H. HERRIES PRESIDING IN COUNCIL. IN pursuance and exercise of the powers and authorities conferred on him by the Stock Act, 1908, His Excel-lency the Governor of the Dominion of New Zealand, acting by and with the advice and consent of the Executive Council of the said Dominion, doth hereby order and declare that the disease known as "filariasis of dogs," a disease to which dogs are subject, is a disease for the purposes of the Stock Act, 1908, and shall be subject to the regulations made thereunder and now in force; and it is hereby further declared that this Order in Council shall come into force on and after the publication hereof in the come into force on and after the publication hereof in the New Zealand Gazette.

J. F. ANDREWS, Clerk of the Executive Council.

Opening Settlement Land in Auckland Land District for Selection.

ISLINGTON, Governor.

ISLINGTON, Governor. INCOMPACTION, Governor. IN pursuance and exercise of the powers and authorities conferred upon me by the Land Act, 1908, and the Land for Settlements Act, 1908, I, John Poynder Dickson-Poynder, Baron Islington, the Governor of the Dominion of New Zealand, do hereby declare that the settlement land described in the Schedule hereto shall be open for selection on renewable lease on Mondav, the twenty-seventh day of January, one thousand nine hundred and thirteen, at the rental mentioned in the said Schedule; and I do also declare that the said land shall be leased under and subject to the provisions of the said Acts provisions of the said Acts.

SCHEDULE.

Augkland Land District. -- Waikato County. -- Cambridge Survey District.---Karapiro Settlement.

First-class Land.

Section.		Block.	ck. Area. Capital Value.		·	Half Re	-yea ntal	rly						
7	i	IX	1	A. 38	в. 0	P. 0	1	£ 460	s. 0	d. 0	1	£ 10	s. 7	d. 0

Weighted with £723 10s., valuation for improvements consisting of six-roomed house, stable, wagon-shed, milking-shed, outbuildings, hydraulic ram, fruit trees, fencing, and

shea, outbuildings, hydraulic rain, full frees, felicity, and grassing. Altitude, 200 ft. to 270 ft. above sea-level. About thirty acres level land, ploughed, and in good grass; balance gully-face, carrying a certain amount of rough feed. Soil black loam of good quality; well-watered. Situated less than two miles from Cambridge by good road.

As witness the hand of His Excellency the Governor, this twenty-fifth day of November, one thousand nine hundred and twelve.

H. D. BELL, For Minister of Lands.

Opening Settlement Lands in Wellington Land District for Selection.

ISLINGTON, Governor.

I pursuance and exercise of the powers and authorities conferred upon me by the Land Act, 1908. and the Land for Settlements Act, 1908, I, John Poynder Dickson-Poynder, Baron Islington, the Governor of the Dominion of New Zealand, do hereby declare that the settlement lands described in the Schedule hereto shall be open for selection on renewable lease on Wednesday, the twenty-inith den of Lunnary one theorem of mise hundred and thirteen at day of January, one thousand nine hundred and thirteen, at the rentals mentioned in the said Schedule; and I do also declare that the said lands shall be leased under and subject to the provisions of the said Acts.

SCHEDULE. WELLINGTON LAND DISTRICT.

First-class Land.

Section.	Block.	Area.	Capital Value.	Half-ye arly Rental.
----------	--------	-------	----------------	--------------------------------

MAKARA COUNTY .- HAWTREY SETTLEMENT.

A. R. P. £ s. d. £ s. d. 5 | I | 14 2 10 | 320 0 0 | 7 4 0 Situated on the Wakefield Road, in the Hawtrey Settlewhich is about half a mile distant by a good metalled dray-road. The section comprises hilly land, in grass, with soil of fair quality, on a rock formation.

HUTT COUNTY.—LOWER HUTT BOROUGH.—BELMONT SURVEY DISTRICT.—NORMANDALE SETTLEMENT.

83 | VIII | 13 1 24 | 470 0 0 | 10 11 6 The improvements not included in the price of the land,

The improvements not included in the price of the land, but which must be paid for in cash, comprise 23 chains of fencing, shell shed of sawn timber with iron roof, and exca-vation for building, valued at £39 7s. 6d. Situated on the west side of the Miromiro Road, in the Normandale Settlement, the access being from the Lower Hutt Railway-station, which is about three-quarters of a mile dis-tant by a good metalled dray-road. The section comprises steep sidling land, which has been grassed. The soil is of light quality, on clay and rock formation. Elevation ranges from 400 ft. to 700 ft. above sea-level.

As witness the hand of His Excellency the Governor, this twenty-seventh day of November, one thou-sand nine hundred and twelve.

H. D. BELL. For Minister of Lands.

Opening National Endowment Lands in Auckland Land District for Selection.

ISLINGTON, Governor.

TN pursuance and exercise of the powers and authorities conferred upon me by the Land Act, 1908, I, John Poynder Dickson-Poynder, Baron Islington, the Governor of the Dominion of New Zealand, do hereby declare that the national endowment lands described in the Schedule hereto shall be open for selection on renewable lease on Monday, the twentr seventh day of Lowerry one theorem. twenty-seventh day of January, one thousand nine hundred and thirteen, at the rentals mentioned in the said Schedule; and I do also declare that the said lands shall be leased under and subject to the provisions of the said Act.

SCHEDULE

AUCKLAND LAND DISTRICT.

Second-class Land.

Section.	Block.	Area.	Capital Value.	Half-yearly Rental.

WHANGAREI COUNTY .--- OPUAWHANGA SURVEY DISTRICT.

A. R. P. £ s. d. £ s. d. 33 | XI | 552 2 10 | 710 0 0 | 14 4 0 Altitude, 600 ft. to 900 ft. above sea-level. Very broken land; about 80 acres fern, balance heavy mixed forest com-prising rata, rimu, tawa, hinau, and some totara, difficult to get out (about 25,000 sup. ft.); thick undergrowth of kohe-kohe, lancewood, and rewarewa. Soil of second-class quality -yellow clay, with pipeclay in places; well watered by streams. Situated about seven miles from Hikurangi Rail-way-station-six miles formed cart-road. balance at present way-station-six miles formed cart-road, balance at present unformed.

WHANGAREI COUNTY .--- HUKERENUI SURVEY DISTRICT.

what define contribution of the matrix of the second seco cart-road.

As witness the hand of His Excellency the Governor, this twenty-seventh day of November, one thousand nine hundred and twelve.

H. D. BELL, For Minister of Lands.

Opening National Endowment Land in Auckland Land District for Selection.

ISLINGTON, Governor.

ISLINGTON, Governor. IN pursuance and exercise of the powers and authorities conferred upon me by the Land Act, 1908, I, John Poynder Dickson-Poynder, Baron Islington, the Governor of the Dominion of New Zealand, do hereby declare that the national endowment land described in the Schedule hereto shall be open for selection on renewable lease on Monday, the twenty-seventh day of January, one thousand nine hundred and thirteen, at the rental mentioned in the said Schedule; and I do also declare that the said land shall be leased under and subject to the provisions of the said Act. Act.

SCHEDULE.

Auceland Land District.—Raglan County.—Rangiriri Survey District.

Second-class Unsurveyed Land.

Section.	Block.	A	rea.		Capita	l Va	lue.	Half- Re	yea ntal	rly
			_	_	0					

A. R. P. \pounds s. d. \pounds s. d. 4 | VI | 610 0 0 | 310 0 0 | 6 4 0 Altitude, 30 ft. to 250 ft. above sea-level. About 450 acress fair to poor wiwi swamp; balance undulating fern and manuka country. The dry land is clay soil of inferior quality; watered by swamp. Situated about eight miles from Huntly by formed road.

As witness the hand of His Excellency the Governor, this twenty-seventh day of November, one thou-sand nine hundred and twelve.

H. D. BELL, For Minister of Lands.

Opening National Endowment Lands in Taranaki Land District for Selection.

ISLINGTON, Governor.

N pursuance and exercise of the powers and authorities IN pursuance and exercise of the powers and authorities conferred upon me by the Land Act, 1908, I, John Poynder Dickson-Poynder, Baron Islington, the Governor of the Dominion of New Zealand, do hereby declare that the national endowment lands described in the Schedule hereto shall be open for selection on renewable lease on Tuesday, the fourteenth day of January, one thousand nine hundred and thirteen, at the rentals mentioned in the said Schedule; and I do also declare that the said lands shall be leased under and subject to the provisions of the said Act. said Act.

SCHEDULE.

TARANAKI LAND DISTRICT.

·				
Section.	Block.	Area.	Capital Value.	Half-yearly Rental.

FIRST-CLASS LAND.

Waitomo County .- Totoro Survey District.

A. R. P. £ s. d. £ s. d. 3 | II | 265 3 0 | 340 0 0 | 6 16 0 Weighted with £25 12s., valuation for improvements con-sisting of 14 chains of fencing and house. Situated on the Mangapeehi Road. Access is from Te Kuiti Railway-station, which is about nine miles and a h4lf distant by a dray-road—metalled for eight miles and a half and formed for remaining distance. The section comprises high fern hills, falling very steeply to Mangapeehi Stream on the northern boundary. The soil is of rather inferior quality, resting on a rhyolite formation. The section is not well watered. SECOND-CLASS LAW

SECOND-CLASS LAND.

Clifton County .--- Upper Waitara Survey District.

VIII | 1,100 0 0 | 1,930 0 0 | 38 12 0 4 Situated on the Makino North Road, distant twelve miles from Uruti, via Makino North, Rerekino, Moki, and Uruti Roads. Access is from Uruti—by dray-road for six miles, bridle-track for six miles, and unformed road for 30 chains. The section comprises broken country. The soil is of fair quality, on a papa formation. The forest consists of tawa,

rimu, kahikatea, hinau, &c., with an undergrowth of karamu &c. The section is well watered. Elevation ranges from 500 ft. to 1,320 ft. above sea-level.

As witness the hand of His Excellency the Governor, this twenty-seventh day of November, one thousand nine hundred and twelve.

H. D. BELL For Minister of Lands.

Opening Lands in Taranaki Land District for Sale or Selection.

ISLINGTON, Governor.

ISLINGTON, GOVERNOF. ISLINGTON, GOVERNOF. ISLINGTON, GOVERNOF. IN pursuance and exercise of the powers and authorities con-ferred upon me by the Land Act, 1908, I, John Poynder Dickson-Poynder, Baron Islington, the Governor of the Do-minion of New Zealand, having received the report of the Under-Secretary in this behalt, as provided by section one hundred and fifty-four of the said Act, do hereby declare that the lands described in the Schedule hereto shall be open for sale or selection on Tuesday, the fourteenth day of January, one thousand nine hundred and thirteen; and also that the lands mentioned in the said Schedule may, at the option of the applicant, be purchased for cash, or be selected for occupation with right of purchase, or on renew-able lease; and I do hereby also fix the prices at which the said lands shall be sold, occupied, or leased, as mentioned in the said Schedule hereto, and do declare that the said lands shall be sold, occupied, or leased under and subject to the provisions of the Land Act, 1908.

SCHEDULE.

TARANAKI LAND DISTRICT.

i Occupation i Cash i Cash i Or i Purchase: i Purchase: i Purchase: i Purchase: i Purchase: i Purchase: i Purchase:

FIRST-CLASS LAND.

Waitomo County .- Totoro Survey District.

Watcomo County.— Totoro Survey District. A. R. P. £ s. d. £ s. d. £ s. d. 4 | V | 173 2 0 | 440 0 0 | 11 0 0 | 8 16 0 6 | " | 164 2 0 | 420 0 0 | 10 i0 0 | 8 8 0 Situated on the Mapara Road. Access is from Te Kuiti. Section 4 sixteen miles and Section 6 fifteen miles and a half distant by a dray-road for fifteen miles; the remaining dis-tance is unformed road. The sections vary from fair to steep and broken country, covered with a mixed bush of tawa, kahikatea, rimu, rata, hinau, and scrub. Good home-stead sites are obtainable. The soil is good; well watered.

Waitomo County .- Mapara Survey District.

15 | XI | 161 0 0 | 330 0 0 | 8 5 0 | 6 12 0 Weighted with £188 7s. 6d., valuation for improvements consisting of 73 acres felling and grassing, whare, and frame of hut.

Situated on the Mapiu Road, with a frontage to the Mapiu Stream on the south-east boundary. Access is from Waimiha Railway-station, which is about fourteen miles distant by the Takiri Road, eight miles of which is a formed dray-road; the remaining distance, via Mapiu Road, is formed dray-road to within two miles of the section, the last two miles being good riding-track, but not yet fit for wheel traffic. The section comprises low-lying bush ridges, falling away to flats on the Mapiu Road and stream. On a portion of the north-east end the bush is light, but the remainder is covered with heavy forest. The soil is of light quality, on a papa formation. The forest is heavy, comprising tawa, rimu, kahi-katea, matai, tawhero, &c., with a heavy undergrowth of supplejack, mahoe, raurekau, konini, &c. The section is well watered. miha Railway-station, which is about fourteen miles distant

 $3 \mid XII \mid 170 \quad 0 \quad 0 \mid 510 \quad 0 \quad 0 \mid 12 \quad 15 \quad 0 \mid 10 \quad 4 \quad 0$ Weighted with £62 15s., valuation for improvements consisting of 12 acres felling and grassing and 14 acres felled only

only. Situated on the Mangaiti Road. Access is from Waimiha Railway-station, which is about fifteen miles distant by formed dray-road for twelve miles, the remainder being partly formed dray-road and 6 ft. track. The section com-prises heavy bush country, falling from fairly high ridge at the back to easy undulating country on the road frontage. The greater portion of the section is suitable for dairying. The soil is of very good quality, resting on a papa formation. The forest is heavy, comprising tawa, rimu, matai, &c., with

3402

THE NEW ZEALAND GAZETTE.

|--|

a heavy undergrowth of mahoe, supplejack, raurekau, ta-whero, &c. The section is well watered. Elevation ranges from about 1,100 ft. to 1,500 ft. above sea-level.

Ohura County .- Heao Survey District.

Ohura County.—Heao Survey District. A. R. P. £ s. d. '£ s. d. £ s. d. 5 | II | 151 2 0 | 310 0 0 | 7 15 0 | 6 4 0 Situated on the Tokirima Road, about a mile and a quarter from Tokirima Post-office, and about two miles from the school. Access is from Ohura (Mangaroa), which is about eleven miles distant by dray-road. There is a dray-road from Ohura to the Main Trunk line at Ongarue, dis-tant about twenty-nine miles. The section comprises flat to easy slopes and steep country. The soil is of fair to good quality, on a papa formation. The forest is light, consisting of fern, manuka, tutu, kowhai, tawa, tawhero, rewarewa, &c. The section is fairly well watered.

SECOND-CLASS LAND.

Clifton County .- Mimi Survey District.

Crifton County.—Maint Survey District. 67 |X| 250 0 0 | 290 0 0 | 7 5 0 | 5 16 0 Situated on the Wai-iti Road. Access is from Urenui, which is about eleven miles distant via the North Road, four miles of which is metalled and five miles formed dray-road. The section comprises very rough and narrow ridges, with steep spurs running down to stream through middle of sec-tion. The soil is of fair quality, on a papa formation. The forest is fairly heavy, comprising rata, tawa, rewarewa, rimu, &c., with a dense undergrowth of supplejack, kiekie, &c. The section is well watered.

Clifton County.-Upper Waitara Survey District.

Clifton County.—Upper Waitara Survey District. 4 | III | 700 0 0 | 700 0 0 | 17 10 0 | 14 0 0 Situated on the May Road. Access is from Uruti, which is about seven miles and a half distant, about four miles being dray-road and the remainder formed track. The sec-tion comprises easy to steep slopes and ridges, with a small portion of undulating country at the north end, where a site for homestead could be obtained. The soil is of good quality, on a papa and sandstone formation. The forest is fairly heavy, consisting of tawa, rata, rimu, towhai, hinau, &c., with a medium undergrowth of supplejack, kiekie, &c. The section is well watered.

Clifton County .--- Waro Survey District.

Clatton County.—Waro Survey District. 7 | XIII | 905 0 0 | 460 0 0 | 11 10 0 | 9 4 0 8 | $_{\pi}$ | 760 0 0 | 380 0 0 | 9 10 0 | 7 12 0 Situated on the Boar Road. Access is from Tongaporutu, distant about fifteen miles and a half by unmetalled dray-road. The sections comprise hilly and broken forest country, covered with fairly heavy forest of birch, tawa, rimu, hinau, rata, &c., with a medium undergrowth. Fair to good soil; formation chiefly papa, with a little sandstone; well watered. The elevation ranges from 100 ft. to 900 ft. above sea-level, the ridges averaging about 400 ft. above the valleys.

Ohura County.—Aria Survey District.

14 | XVI | 382 2 38 | 1,060 0 0 | 26 10 0 | 21 4 0 Situated on the Whenuakura East Road. Access is from Matiere, which is about four miles and a half dista.t—by dray-road for about three miles and a half, the remaining distance being horse-track only. The nearest school and post-office is at Otangiwai, about three miles and a half distant. The is at Otangiwal, about three miles and a hair distant. The section comprises flat to easy and fairly steep country. The soil is of fair to good quality, on a papa formation. The forest is mixed, consisting of fern, manuka, tawhero, tawa, hinau, rata, rimu, &c., with a fairly dense undergrowth of supplejack, ponga, raurekau, koromiko, fern, &c. The sec-tion is well watered.

As witness the hand of His Excellency the Governor, this twenty-seventh day of November, one thou-sand nine hundred and twelve.

H. D. BELL, For Minister of Lands.

Opening Lands in Auckland Land District for Sale or Selection.

ISLINGTON, Governor.

N pursuance and exercise of the powers and authorities conferred upon me by the Land Act, 1908, I, John Poynder Dickson-Poynder, Baron Islington, the Governor of the Dominion of New Zealand, having received the report

of the Under-Secretary in this behalf, as provided by section one hundred and fifty-four of the said Act, do hereby declare that the lands described in the Schedule hereto shall be open that the lands described in the Schedule hereto shall be open for sale or selection on Monday, the twenty-seventh day of January, one thousand nine hundred and thirteen; and also that the lands mentioned in the said Schedule may, at the option of the applicant, be purchased for cash, or be selected for occupation with right of purchase, or on renewable lease; and I do hereby also fix the prices at which the said lands shall be sold, occupied, or leased, as mentioned in the said Schedule hereto and do declare that the said lands shall be sold, occupied, or leased under and subject to the pro-visions of the Land Act, 1908.

SCHEDULE.

AUCKLAND LAND DISTRICT.-RAGLAN COUNTY.-PIRONGIA PARISH.

Second-class Land.

Section.	Block.	Area	•	Pui		se:	Pur Hal	a Rj of cha	ight se: arly	Rene Le Half	ase	: .rly
			-	e	~	a	e	~	a	e	~	a

A. R. P. \pounds s. d. \pounds s. d. \pounds s. d. 246 | . | 47 2 33 | 80 0 0 | 2 0 0 | 1 12 0 Altitude, 200 ft. to 300 ft. above sea-level. Undulating land, covered with fern and scrub. Soil of medium quality, on sandstone formation; indifferently watered by springs. Situated about nine miles from Whatawhata by good road.

174, 175.176, 177 200 2 26 210 0 0 5 5 0 4 4 0 Altitude, 200 ft. to 600 ft. above sea-level. Undulating to Attitude, 200 ft. to 600 ft. above sea level. Undulating to broken land; fern spurs, with a clump of light mixed forest, and a large amount of gorse in gullies. Soil of second-class quality, on clay subsoil; well watered by streams. Situated about eight miles from Pirongia—about half a mile track, and balance fair road.

As witness the hand of His Excellency the Governor, this twenty-seventh day of November, one thousand nine hundred and twelve.

H. D. BELL, For Minister of Lands.

Opening Lands in Auckland Land District for Sale or Selection.

ISLINGTON, Governor.

TN pursuance and exercise of the powers and authorities Conferred upon me by the Land Act, 1908, I, John Poynder Dickson-Poynder, Baron Islington, the Governor of the Dominion of New Zealand, having received the report of the Under-Secretary in this behalf, as provided by section one hundred and fifty-four of the said Act, do hereby declare that hundred and fifty-four of the said Act, do hereby declare that the lands described in the Schedule hereto shall be open for sale or selection on Monday, the twenty-seventh day of Janu-ary, one thousand nine hundred and tbirteen; and also that the lands mentioned in the said Schedule may, at the option of the applicant, be purchased for cash, or be selected for occupation with right of purchase, or on renewable lease; and I do hereby also fix the prices at which the said lands shall be sold, occupied, or leased, as mentioned in the said Schedule hereto, and do declare that the said lands shall be sold, occupied, or leased under and subject to the provisions of the Land Act, 1908.

SCHEDULE.

AUCKLAND LAND DISTRICT.

Second-class Land.

годар.	Section.	Block.	Area.	Cash Purchase: Total Price.	Occupation with Right of Purchase: Half-yearly Rent.	Lease: Half-yearly
--------	----------	--------	-------	-----------------------------------	---	-----------------------

HOKIANGA COUNTY .--- MANGAMUKA SURVEY DISTRICT.

A. R. P. \pounds s. d. \pounds s. d. \pounds s. d. 2 | VII | 151 0 28 | 100 0 0 | 2 10 0 | 2 0 0 Altitude, 10 ft. to 350 ft. above sea-level. Hilly land, covered with fern and manuka, except a few acres of light ordinary mixed forest. Soil heavy clay and pipeclay of in-ferior quality, on clay subsoil; indifferently watered by springs, liable to dry up in summer. Situated about three miles from Horeke, and about five miles from Kohukohu by tidal river, or three miles from Rangiahua by water and partly formed bridle-track.

|--|

HOKIANGA COUNTY .--- TUTAMOE SURVEY DISTRICT.

HOKIANGA COUNTY.—TUTAMOE SURVEY DISTRICT. A. B. P. \pounds s. d. \pounds s. d. \pounds s. d. 5, 5A | VIII | 416 2 10 | 420 0 0 | 10 10 0 | 8 8 0 6, 6A | | 810 2 0 | 810 0 0 | 20 5 0 | 16 4 0 Altitude, 400 ft. to 1,000 ft. above sea-level. About 2 acres flat on Section 5, balance undulating to broken land; about 100 acres in each section poor manuka-bush spurs and old kauri-workings; balance light to heavy mixed forest comprising taraire, rata, tawa, hinau, manuka, and a few kauri-rickers, kahikatea, rimu, and totara trees, only sufficient for selectors' requirements; dense undergrowth of kiekie, fern, supplejack, &c. Situated about thirty-seven miles from Whangarei—twelve miles metalled cart-road, twenty-two miles partly metalled cart-road, and balance 6 ft. track. miles partly metalled cart-road, and balance 6 ft. track.

WHANGAREI COUNTY .- MANGAKAHIA SURVEY DISTRICT.

WHANGAREL COUNTY.—MANGARAHA SOLVET DISTACT. 25 | XI | 434 3 0 | 280 0 0 | 7 0 0 | 5 12 0 Altitude, 100 ft. to 300 ft. above sea-level. Undulating fern and manuka country, with a few swampy gullies. Soil clay and pipeclay of inferior quality, on slate formation; in-differently watered in summer by swampy springs. Situated about twenty-one miles from Whangarei by formed cart-road, of which six miles is metalled.

As witness the hand of His Excellency the Governor, this twenty-seventh day of November, one thou-sand nine hundred and twelve.

> H. D. BELL. For Minister of Lands.

Opening Lands in Auckland Land District for Sale or Selection.

ISLINGTON, Governor.

ISLINGTON, Governor. IN pursuance and exercise of the powers and authorities conferred upon me by the Land Act, 1908, I, John Poynder Dickson-Poynder, Baron Islington, the Governor of the Dominion of New Zealand, having received the report of the Under-Secretary in this behalf, as provided by section one hundred and fifty-four of the said Act, do hereby declare that the lands described in the Schedule hereto shall be open for sale or selection on Monday, the twenty-seventh day of Janu-ary, one thousand nine hundred and thirteen; and also that the lands mentioned in the said Schedule may, at the option of the applicant, be purchased for cash, or be selected for occupation with right of purchase, or on renewable lease; and I do hereby also fix the prices at which the said lands shall be sold, occupied, or leased, as mentioned in the said shall be sold, occupied, or leased, as mentioned in the said Schedule hereto, and do declare that the said lands shall be sold, occupied, or leased under and subject to the provisions of the Land Act, 1908.

SCHEDULE. AUCKLAND LAND DISTRICT.

Second-class Land.

đ			Cash	Occupation with Right	
Section	Block.	Area.	Cash Purchase: Total Price.	with Right of Purchase: Half-yearly Rent.	Lease:

WAITOMO COUNTY .- MAUNGAMANGERO SURVEY DISTRICT.

WAITOMO COUNTY.—MAUNGAMANGERO SURVEY DISTRICT. A. R. P. £ s. d. £ s. d. £ s. d. 27 | VII | 200 0 0 | 280 0 0 | 7 0 0 | 5 12 0 Altitude, 800 ft. to 1,000 ft. above sea-level. About 20 acres felled and partly burnt, but now overgrown with scrub ; balance heavy mixed forest comprising tawa, rimu, rata, towai, tawhero, kahikatea, with heavy undergrowth of ma-hoe, supplejack, makomako, punga. Soil of medium quality on limestone formation ; well watered by small streams. Fronts Mahoenui-Kawhia Road, about twenty-four miles from Te Kuiti—about twenty miles dray-road, three miles 6 ft. track, balance 3 ft. track.

WAITOMO COUNTY .--- PIRONGIA SURVEY DISTRICT.

5 | XV | 222 1 14 | 340 0 0 | 8 10 0 | 6 16 0 Altitude, 200 ft. to 400 ft. above sea-level. Undulating to broken land, covered with fern and manuka. Light soil of fair quality, on rhyolite formation ; well watered by springs

and swampy streams. Situated about five miles from Kiokio Railway-station by fair road, or eight miles from Otorohanga by wagon-road.

> As witness the hand of His Excellency the Governor, this twenty-seventh day of November, one thousand nine hundred and twelve.

H. D. BELL, For Minister of Lands.

Opening Lands in Auckland Land District for Sale or Selection.

ISLINGTON, Governor.

I N pursuance and exercise of the powers and authorities Conferred upon me by the Land Act, 1908, I, John Poynder Dickson Poynder, Baron Islington, the Governor of the Dominion of New Zealand, having received the report of the Under-Secretary in this behalf, as provided by section one hundred and fifty-four of the said Act, do hereby declare that the lands described in the Schedule hereto shall be open for sale or selection on Monday, the twenty-seventh day of January, one thousand nine hundred and thirteen; and also that the lands mentioned in the said Schedule may, at the option of the applicant, be purchased for cash, or be selected for occupation with right of purchase, or on renewable lease; and I do hereby also fix the prices at which the said lands shall be sold, occupied, or leased, as mentioned in the said Schedule hereto, and do declare that the said lands shall be sold, occupied, or leased under and subject to the provisions of the Land Act, 1908. TN pursuance and exercise of the powers and authorities

SCHEDULE.

AUCKLAND LAND DISTRICT.

Second-class Land.

ROTORUA COUNTY .-- ROTORUA SURVEY DISTRICT.

ROTORUA COUNTY.—ROTORUA SURVEY DISTRICT. A. R. P. \pounds s. d. \pounds s. d. \pounds s. d. 16 | XIII | 202 2 26 | 410 0 0 | 10 5 0 | 8 4 0 Altitude, 1,750 ft. to 1,800 ft. above sea-level. Undulating to level land; about 10 acres cleared but not grassed, and now in fern and scrub; about 30 acres burnt; balance heavy mixed forest comprising tawa, rata, and a few scattered rimu; all the milling-timber having been cutlou; thick under-growth of scrub. Soil of good quality of a sandy nature; section has no surface water. Situated about a mile and a halt from Mamaku Township by formed road.

WHAKATANE COUNTY.-WAIMANA PARISH.

.. | 88 0 0 | 110 0 0 | 2 15 0 | 2 4 0 182

As witness the hand of His Excellency the Governor, this twenty-seventh day of November, one thou-sand nine hundred and twelve.

H. D. BELL, For Minister of Lands.

Notifying Lands in Wellington Land District for Sale by Public Auction.

ISLINGTON, Governor.

ISLINGTON, GOVERNOR. INGION, GOVERNOR. IN pursuance of the powers and authorities conferred upon me by the one-hundred-and-twenty-sixth section of the Land Act, 1908, I, John Poynder Dickson-Poynder, Baron Islington, the Governor of the Dominion of New Zealand, do hereby appoint Wednesday, the twenty-ninth day of Janu-ary, one thousand nine hundred and thirteen, as the time at which the lands described in the Schedule hereto shall be sold by public auction; and I do hereby fix the prices at which the said lands shall be sold as those mentioned in the said Schedule hereto.

Wellington Land District.—Akitio County.—Town of Pongaroa. Section. Block. Area. Upset Price.

Town Land

4 XII A. R. P. £ s. d. Situated in the town of Pongaroa, fronting Piwakawaka Street. Somewhat steep sideling land.

Suburban Land.

16 | 10 1 4 | 110 0 0 Situated in the suburbs of Pongaroa, having a frontage to Urupa Street, which is a formed dray-road. The section comprises easy undulating land, felled and grassed. Soil is of a clayey nature, resting on papa formation.

As witness the hand of His Excellency the Governor, this thirtieth day of October, one thousand nine hundred and twelve.

H. D. BELL, For Minister of Lands.

Opening Town Lands in Wellington Land District for Selection on Renewable Lease.

ISLINGTON, Governor.

ISLINGTON, Governor. IN pursuance and exercise of the powers and authorities conferred upon me by the Land Act, 1908, I, John Poynder Dickson-Poynder, Baron Islington, the Governor of the Dominion of New Zealand, do hereby declare that the town lands described in the Schedule hereto shall be open for selection on renewable lease on Wednesday, the twenty-ninth day of January, one thousand nine hundred and thirtsen at the rental montioned in the schedules. thirteen, at the rentals mentioned in the said Schedule; and I do also declare that the said lands shall be leased under and subject to the provisions of the said Act.

SCHEDULE.

WELLINGTON LAND DISTRICT.

Town Land.

ection.	Block.	Area.	Capital Value.	Half-yearly Rental.	

WAIMARINO COUNTY .- TOWN OF RANGATAUA.

A. R. P. \pounds s. d. \pounds s. d. 13 | II | 0 1 0 | 40 0 0 | 1 0 0 Situated about a quarter of a mile from Rangataua Rail-way-station by formed dray-road, partly metalled. All flat land felled. Soil is of a loamy nature, on grit formation.

 $6 \mid VII \mid 0 \mid 1 \mid 0 \mid 40 \mid 0 \mid 1 \mid 0 \mid 0$ Situated about a quarter of a mile from the Rangataua Rail-way-station by metalled road. Flat land, all felled and in grass; swampy in places, but there is sufficient dry ground to build on. Soil of a light loamy nature, on grit formation. Elevation, about 2,200 ft. above sea-level.

WAIMARINO COUNTY .--- TOWN OF HOROPITO WEST.

I $\begin{array}{ccc} 0 & 1 & 0 \\ 0 & 1 & 0 \end{array}$ 70 0 0 70 0 0 10 $\begin{array}{c}
 1 & 15 \\
 1 & 15
 \end{array}$ 22 Weighted with £3, valuation for improvements consisting of stumping.

10 | III | 0 1 9 | 40 0 0 | 1 0 0 Weighted with £58, valuation for improvements consisting of a two-roomed house and shed, fencing, and stumping.

All the lots comprise flat land; felled. Soil of a light loamy nature, on a grit formation.

hature, on a grie tormation. $4 \mid XV \mid 0 \quad 1 \quad 32 \mid 60 \quad 0 \quad 0 \mid 1 \quad 10 \quad 0$ Weighted with £18 10s., valuation for improvements con-sisting of fencing, grassing, stumping, and logging-up. Situated on the main road, the access being from Horopito West Railway-station, which is about a quarter of a mile distant by metalled road. Flat or slightly undulating open land with coll of a loamy nature on a grit and clay formaland, with soil of a loamy nature, on a grit and clay formation.

As witness the hand of His Excellency the Governor, this twenty-seventh day of November, one thou-sand nine hundred and twelve.

> H. D. BELL, For Minister of Lands.

Land temporarily reserved as a Site for a Post-office in Mata-mata Township, Auckland Land District.

ISLINGTON, Governor.

ISLINGTON, Governor. WHEREAS by the three - hundred - and - twenty - first section of the Land Act, 1908, it is enacted that the Governor may from time to time, either by general or particular description, and whether the same has been surveyed or not, reserve from sale temporarily, notwith-standing that the same may be then held under pastoral license, any Crown lands which in his opinion are required for any of the purposes in the said section mentioned : And whereas by the sixty-ninth section of the Land for Settlements Act, 1908, it is further provided that the Governor may from time to time, as he thinks fit, set aside reserves for any specified public purpose out of land ac-quired under the last-mentioned Act, provided that no land so acquired shall be set aside for endowments : Now, therefore, I, John Poynder Dickson - Poynder, Baron Islington, the Governor of the Dominion of New Zealand, in pursuance and exercise of the powers and authorities conferred upon me by the said Acts, do hereby temporarily reserve from sale the land in the Auckland Land District described in the Schedule hereunder written, as a site for a post-office.

site for a post-office.

SCHEDULE.

SCHEDULE. ALL that area in the Auckland Land District, containing by admeasurement 1 rood, more or less, being Lot 16 of Block VII, Matamata Township. Bounded towards the north-east by Lot 14, Block VII, Matamata Township, 100 links; towards the south-east by Lot 17 of Block VII aforesaid, 250 links; towards the south-west by Tui Street, 100 links; and towards the north-west by Arawa Street, 250 links : be all the afore-said linkages more or less: as the same is delineated on the plan marked L. and S. 5926/2, deposited in the Head Office, Department of Lands and Survey, at Wellington, and there-on edged red. (Auckland Plan 13203, blue.)

As witness the hand of His Excellency the Governor, this nineteenth day of November, one thousand nine hundred and twelve.

H. D. BELL. For Minister of Lands.

Land temporarily reserved as a Site for a Public Hospital in the Town of Ross, Westland Land District.

ISLINGTON, Governor.

ISLINGTON, Governor. WHEREAS by the three-hundred - and - twenty - first section of the Land Act, 1908, it is enacted that the Governor may from time to time, either by general or particular description, and whether the same has been surveyed or not, reserve from sale temporarily, notwith-standing that the same may be then held under pastoral license, any Crown lands which in his opinion are required for any of the purposes in the said section mentioned : Now, therefore, I, John Poynder Dickson-Poynder, Baron Islington, the Governor of the Dominion of New Zealand, in pursuance and exercise of the powers and authorities conferred upon me by the said Act, do hereby temporarily reserve from sale the land in the Westland Land District described in the Schedule hereunder written, as a site for a public hospital.

as a site for a public hospital.

SCHEDULE.

ALL that area in the Westland Land District, containing by admeasurement 2 roods 22 perches, more or less, being Re-serve 1470, Town of Ross, Block II, Totara Survey District. Bounded towards the north-west by Duff Street for a distance Bounded towards the north-west by Duff Street for a distance of 256 links; towards the north-east by Gay Street, a dis-tance of 250 links; towards the south-east by Park Terrace, a distance of 256 links; and towards the south-west by Crown land, a distance of 250 links: be all the aforesaid linkages more or less: as the same is delineated on the plan marked L. and S. 1912/1123, deposited in the Head Office, Department of Lands and Survey, at Wellington, and thereon coloured red coloured red.

> As witness the hand of His Excellency the Governor, this twentieth day of November, one thousand nine hundred and twelve.

H. D. BELL, For Minister of Lands.

s

SCHEDULE.

Lands temporarily reserved in the Nelson Land District.

ISLINGTON, Governor.

W HEREAS by the three - hundred - and - twenty - first section of the Land Act, 1908, it is enacted that the Governor may from time to time, either by general or particular description, and whether the same has been surveyed or not, reserve from sale temporarily, notwith-standing that the same may be then held under pastoral license, any Crown lands which in his opinion are required for any of the nurposes in the said section mentioned :

for any of the purposes in the said section metricond : Now, therefore, I, John Poynder Dickson - Poynder, Baron Islington, the Governor of the Dominion of New Zealand, in pursuance and exercise of the powers and authorities conferred upon me by the said Act, do hereby temporarily reserve from sale the lands in the Nelson Land District described in the Schedule hereunder written, for the purposes in the said Schedule specified at the end of the respective descriptions of the lands so intended to be temporarily reserved.

SCHEDULE.

ALL that area in the Nelson Land District, containing by admeasurement I acre, more or less, and being Section 28, Block XIV, Wangapeka Survey District. Bounded towards The north-east by the road along the left bank of the River Dart, towards the north by Section 24, and towards the west and south by section 27. For gravel purposes.

Also all that area in the Nelson Land District, containing by admeasurement 1 acre, more or less, and being Section 29, Block XIV, Wangapeka Survey District. Bounded towards the east by the road along the left bank of the River Dart,

and towards the north, west, and south by Section 27 of the before-mentioned Block XIV. For gravel purposes. As the same are delineated on the plan marked L. and S. 1912/1288A, deposited in the Head Office, Department of Lands and Survey, at Wellington, and thereon bordered red.

Also all that area in the Nelson Land District, containing by admeasurement 1 acre, more or less, and being Section 13, Block II, Tadmor Survey District. Bounded towards the Block II, Tadmor Survey District. Bounded towards the south-east by the road along the left bank of the River Dart, and towards the north-east, north-west, and south-west by Section 6 of the before-mentioned Block II. For gravel purposes.

Also all that area in the Nelson Land District, containing by admeasurement 1 acre, more or less, and being Section 14, Block II, Tadmor Survey District. Bounded towards the north-east by the road along the left bank of the River Dart, and towards the north-west, south-west, and south-east by Section 7 of the before-mentioned Block II. For gravel purpos

Also all that area in the Nelson Land District, containing by admeasurement I acre, more or less, and being Section 15, Block II, Tadmor Survey District. Bounded towards the south-west by the road along the right bank of Christian's Creek, and towards the north-west, north-east, and south-east by Section 9 of the before-mentioned Block II. For gravel purposes.

As the same are delineated on the plan marked L. and S. 1912/1288B, deposited in the Head Office, Department of Lands and Survey, at Wellington, and thereon bordered red.

Lands and Survey, at Wellington, and thereon bordered red. Also all that area in the Nelson Land District, containing by admeasurement 2 acres 3 roods 18.8 perches, more or less, being Section 103 of the Mining Township of Hukawai. Bounded towards the north and north-east by the road along the left bank of Snowy River; towards the south by Sections 101, 99, 97, 95, 93, 91, 89, 87, 85, 83, and 81 and by Absalom Street; and towards the south-west by Absalom Street and Sections 79, 77, 75, 73, and 71: as the same is delineated on the plan marked L. and S. 1912/1288c, de-posited in the Head Office, Department of Lands and Survey, at Wellington, and thereon bordered red. As a site for a public school. public school.

Also all that area in the Nelson Land District, containing by admeasurement 3 roods, more or less, being Sections 49, 51, and 52 of the Mining Township of Hukawai. Bounded towards the north-west by Section 45, towards the north-east by Sections 47 and 53, towards the south-east by Lewis Street, and towards the south-west by Montgomerie Street. As a site for while buildings of the Cancel Covernment As a site for public buildings of the General Government. Also all that area in the Nelson Land District, containing

Also all that area in the Nelson Land District, containing by admeasurement 3 acres 3 roods 26.5 perches, more or less, being Section 104 of the Mining Township of Hukawai. Bounded towards the north-west by Lewis Street, towards the north-east by the road along the left bank of Snowy River, towards the south-east by McColl Street, and towards the south-west by Montgomerie Street. For a public recrea-tion-ground tion-ground.

Also all that area in the Nelson Land District, containing by admeasurement I rood, more or less, being Section 63 of the Mining Township of Hukawai. Bounded towards the north-west by Section 62, towards the north-east by Montgomeric Street, towards the south-east by McColl Street, and towards the south-west by a line parallel to the north-east boundary. For purposes of public utility. As the same are delineated on the plan marked L. and S. 1912/12880, deposited in the Head Office, Department of

Lands and Survey, at Wellington, and thereon bordered red.

Also all that area in the Nelson Land District, containing Also all that area in the Nelson Land District, containing by admeasurement 2 acres, more or less, being Section 19, Block II, Tutaki Survey District. Bounded towards the north-east and south-east generally by the road along the left bank of the Mangles River, towards the south-west by the road forming part of the north-east boundary of Sec-tion 13, Block II, before mentioned. For gravel purposes. Also all that area in the Nelson Land District, containing by admeasurement 3 acres, more or less, being Section 18, Block II, Tutaki Survey District. Bounded towards the south-west and north-west generally by the Blackwater River

south-west and north-west generally by the Blackwater River, towards the north-east generally by the Mangles River, and towards the south generally by the road forming part of the boundary of Section 5, Block VII, of the before-mentioned survey district. As a site for a public school. Also all that area in the Nelson Land District, containing

Also all that area in the Nelson Land District, containing by admeasurement 1 acre, more or less, being Section 8, Block VII, Tutaki Survey District. Bounded towards the south-west generally by the road along the right bank of the Blackwater River, towards the west and north-east by Sec-tion 6 of the before-mentioned Block VII, and towards the south by Section 3 of the said block. For gravel purposes.

As the same are delineated on the plan marked L. and S. 1912/1288E, deposited in the Head Office, Department of Lands and Survey, at Wellington, and thereon bordered red.

Also all that area in the Nelson Land District, containing by admeasurement 3 acres, more or less, being Section 9, Block VII, Tutaki Survey District. Bounded towards the south-east by the left branch of the Blackwater River, to-wards the west generally by the road along the right bank of the Blackwater River, and towards the north and east by Section 3 of the hofere mentioned Plock VII. Section 3 of the before-mentioned Block VII. For gravel purposes

Also all that area in the Nelson Land District, containing by admeasurement 2 acres, more or less, being Section 10, Block VII, Tutaki Survey District. Bounded towards the north and east by Section 4 of the said block, towards the south by Crown lands, and towards the south-west by the road along the right bank of the Blackwater River. For gravel purposes.

As the same are delineated on the plan marked L. and S. 1912/1288F, deposited in the Head Office, Department of Lands and Survey, at Wellington, and thereon bordered red.

As witness the hand of His Excellency the Governor, this twenty-eighth day of November, one thou-sand nine hundred and twelve.

H. D. BELL For Minister of Lands.

Land temporarily reserved as an Addition to a Site for a Public School in Mamaku Village, Auckland Land District.

ISLINGTON, Governor.

WHEREAS by the three - hundred - and - twenty - first section of the Land Act, 1908, it is enacted that the Governor may from time to time, either by general or particular description, and whether the same has been particular description, and whether the same has been surveyed or not, reserve from sale temporarily, notwith-standing that the same may be then held under pastoral license, any Crown lands which in his opinion are required for any of the purposes in the said section mentioned : Now, therefore, I, John Poynder Dickson - Poynder, Baron Islington, the Governor of the Dominion of New Zealand, in pursuance and exercise of the powers and authorities conferred upon me by the said Act, do hereby temporarily reserve from sale the land in the Anckland Land

temporarily reserve from sale the land in the Auckland Land District described in the Schedule hereunder written, as an addition to a site for a public school.

SCHEDULE.

ALL that area in the Auckland Land District, containing 2 acres, more or less, being Sections 3 and 4, of Block XXIII. Mamaku Village. Bounded towards the north-east by Sec-tion 5, Block XXIII, Mamaku Village, 500 links; towards the south-east by Tawa Street, 400 links; towards the south-west by Section 2 of the aforesaid block, 500 links; and to-

wards the north-west by Matai Street, 400 links : be all the wards the north-west by Matai Street, and minst be an the aforesaid linkages more or less: as the same is delineated on the plan marked L. and S. 1912/1188, deposited in the Head Office, Department of Lands and Survey, at Wellington, and thereon edged purple. (Auckland Plan 11240, blue.)

As witness the hand of His Excellency the Governor, this twenty-eighth day of November, one thou-sand nine hundred and twelve.

H. D. BELL For Minister of Lands.

Land temporarily reserved for Accommodation-house Purposes in Tekapo and Burke Survey Districts, Canterbury Land District.

ISLINGTON, Governor.

HEREAS by the three - hundred - and - twenty - first section of the Land Act, 1908, it is enacted that the Governor may from time to time, either by general or particular description, and whether the same has been surveyed or not, reserve from sale temporarily, notwith-standing that the same may be then held under pastoral license, any Crown lands which in his opinion are required for any of the purposes in the said section mentioned : Now, therefore, I, John Poynder Dickson - Poynder, Baron Islington, the Governor of the Dominion of New Zealand, in pursuance and exercise of the powers and authorities conferred upon me by the said Act, do hereby temporarily reserve from sale the land in the Canterbury Land District described in the Schedule hereunder written.

Land District described in the Schedule hereunder written. for accommodation-house purposes.

SCHEDULE.

ALL that area in the Canterbury Land District, containing No. 3864 (in red), situated in Blocks XIII and XIV, Tekapo Survey District, and I and II, Burke Survey District, and Survey District, and I and II, Burke Survey District, and bounded as follows: Commencing at the north-west corner of Reserve 2918; thence towards the south-east by that reserve, 10887.7 links; towards the south-west by a line bearing 296° 30', 16167 links; towards the north-west gene-rally by a road along the eastern bank of Tekapo River to the south boundary of Reserve 180; towards the north-east, 2959 links, again towards the north-west, 1270-3 links, and again towards the north-east, 2500 links, by said Reserve 180; and again towards the north-west by Reserves 180 and 2014, 6744.2 links, to a road: thence towards the east generally in and again towards the north-west by Reserves 180 and 2014, 6744-2 links, to a road; thence towards the east generally in a southerly direction by that road to the point of commence-ment: be all the aforesaid linkages more or less: as the same is delineated on the plan marked L. and S. 7217/29, deposited in the Head Office, Department of Lands and Survey, at Wellington, and thereon bordered red.

As witness the hand of His Excellency the Governor, this twenty-eighth day of November, one thou-sand nine hundred and twelve.

H. D. BELL For Minister of Lands.

Land temporarily reserved as a Site for a Public Hall in Pipiroa Township, Auckland Land District.

ISLINGTON, Governor.

W HEREAS by the three - hundred - and - twenty - first W HEREAS by the three - hundred - and - twenty - first section of the Land Act, 1908, it is enacted that the Governor may from time to time, either by general or particular description, and whether the same has been surveyed or not, reserve from sale temporarily, notwith-standing that the same may be then held under pastoral license, any Crown lands which in his opinion are required for any of the purposes in the said section mentioned : Now, therefore, I, John Poynder Dickson - Poynder. Baron Islington, the Governor of the Dominion of New Zealand, in pursuance and exercise of the powers and authorities conferred upon me by the said Act, do hereby temporarily reserve from sale the land in Auckland Land District described in the Schedule hereunder written, as a site for a public hall.

site for a public hall.

SCHEDULE.

ALL that area in the Auckland Land District, containing by admeasurement 1 rood, more or less, being Section 20 of Block VII, Pipiroa Township. Bounded towards the north-east by Section 18, Block VII, Pipiroa Township, 250 links;

towards the south-east by the Pipiroa Road, 100 links; to-wards the south-west by Section 22 of the aforesaid block, 250 links; and towards the north-west by Section 19 of the L and S. 1912/1088, deposited in the Head Office, Depart-ment of Lands and Survey, at Wellington, and thereon edged red. (Auckland Plan 15879, blue.)

As witness the hand of His Excellency the Governor, this twenty-eighth day of November, one thou-sand nine hundred and twelve.

> H. D. BELL. For Minister of Lands.

Lands temporarily reserved for a Public Recreation-ground in the Southland Land District.

ISLINGTON, Governor.

HEREAS by the three - hundred - and - twenty - first section of the Land Act, 1908, it is enacted that the Governor may from time to time, either by general or particular description, and whether the same has been surveyed or not, reserve from sale temporarily, notwith-standing that the same may be then held under pastoral license, any Crown lands which in his opinion are required for any of the purposes in the said section mentioned : Now, therefore, I, John Poynder Dickson - Poynder, Baron Islington, the Governor of the Dominion of New Zealand, in pursuance and exercise of the powers and authorities conferred upon me by the said Act, do hereby temporarily reserve from sale the lands in the Southland Land District described in the Schedule hereunder written, for a public recreation-ground.

for a public recreation-ground.

SCHEDULE.

SCHEDULE. ALL that area in the Southland Land District, containing by admeasurement 747 acres 1 rood 17 perches, more or less, being Section 895, Block LXVII, and Section 896, Block LXIX, Hokonui Survey District. Bounded towards the north by Crown lands, a distance of 12055 7 links and a dis-tance of 6807.7 links; towards the north-east by Section 423, Hokonui Survey District, a distance of 1385 links; towards the south-east by Section 927, Hokonui Survey District, a distance of 6606.6 links; towards the south by a public road, a distance of 325.9 links; towards the south by a public road, a distance of 2835.6 links; again towards the south-east by Section 494, Hokonui Survey District, a distance of 4023.3 links; again towards the south generally by the Waimumu Stream; and towards the south generally by the Waimumu Stream; and towards the north-west by Section 311, Hoko-nui Survey District, a distance of 4083.3 links; be all the aforesaid linkages more or less: as the same is delineated on the plan marked L. and S. 49/30A, deposited in the Head Office, Department of Lands and Survey, at Wellington, and thereon bordered red. thereon bordered red.

Also all that area in the Southland Land District, contain-Also all that area in the Southland Land District, contain-ing by admeasurement 667 acres and 20 perches, more or less, being Section 927, Block LXIX, Hokonui Survey Dis-trict. Bounded towards the north-east by Section 885, Hokonui Survey District, for the following distances: 405-3 links, 628-9 links, 445-9 links, 179-5 links, 879-8 links, 1052 links, 220-3 links, 348-6 links, and 1592-8 links; towards the south-east by the abutment of a public road, by Sections 900 and 901, Hokonui Survey District, again by the abutment of a public road, and by Sections 903 and 904, Hokonui Survey District, a distance of 8165-8 links; towards the south-west by Section 134, Hokonui Survey District, a distance of 1732-2 links, by the abutment of a public road, and again by Sec links, by the abutment of a public road, and again by Sec-tion 134, Hokonui Survey District, a distance of 5982 links; towards the north-west by the abutment of a public road towards the north-west by the abutment of a public road and by Section 896, Hokonui Survey District, a distance of 6831·2 links; again towards the north-east by Section 423, Hokonui Survey District, a distance of 2533 links; and again towards the north-west by Section 423, Hokonui Survey Dis-trict, a distance of 2537·1 links: be all the aforesaid linkages more or less: as the same is delineated on the plan marked L. and S. 49/30B, deposited in the Head Office, Department of Lands and Survey, at Wellington, and thereon bordered red red.

As witness the hand of His Excellency the Governor, this twenty-eighth day of November, one thou-sand nine hundred and twelve.

H. D. BELL, For Minister of Lands.

Land temporarily reserved for a Public Recreation-ground in Block II, Tutamoe Survey District, Auckland Land District.

ISLINGTON, Governor.

ISLINGTON, GOVERNOR. WHEREAS by the three - hundred - and - twenty - first section of the Land Act, 1908, it is enacted that the Governor may from time to time, either by general or particular description, and whether the same has been surveyed or not, reserve from sale temporarily, notwith-standing that the same may be then held under pastoral license, any Crown lands which in his opinion are required for any of the purposes in the said section mentioned : Now, therefore, I, John Poynder Dickson - Poynder, Baron Islington, the Governor of the Dominion of New Zealand, in pursuance and exercise of the powers and authorities conferred upon me by the said Act, do hereby temporarily reserve from sale the land in the Auckland Land District described in the Schedule hereunder written, for a

District described in the Schedule hereunder written, for a public recreation-ground.

SCHEDULE.

ALL that area in the Auckland Land District, containing by ALL that area in the Auckland Land District, containing by admeasurement 10 acres, more or less, being Section 12, Block II, Tutamoe Survey District. Bounded towards the north-west and north-east by lines 1255 and 1026.6 respec-tively; towards the south-east by a line and by Section 11, Block II, Tutamoe Survey District, 1255 links; and towards the south-west by the Raparapahoe Road, 1027.7 links: be all the aforesaid linkages more or less: as the same is deline-ated on the plan marked L. and S. 4015/3, deposited in the Head Office, Department of Lands and Survey, at Welling-ton, and thereon edged red. (Auckland Plan 16740, blue.)

As witness the hand of His Excellency the Governor, this twenty-eighth day of November, one thou-sand nine hundred and twelve.

> H. D. BELL, For Minister of Lands.

Notifying the Proposed Exchange of Crown Land in the Southland Land District for other Land.

ISLINGTON, Governor.

WHEREAS by section one hundred and forty-two of the Land Act, 1908, it is enacted that it shall be lawful for the Governor, whenever he deems it expedient in the public interest, to grant in fee-simple any area of Crown land which is subject to the provisions of the said Act in exchange for the fee-simple of any other land which in his opinion is of approximately equal value : And whereas, in the opinion of the Governor, it is ex-

And whereas, in the opinion of the Governor, it is ex-pedient to exchange the Crown land described in First Schedule for the land described in Second Schedule, and

the owner of the land described in the Second Schedule, and the owner of the land described in the Second Schedule has agreed to such exchange: Now, therefore. His Excellency the Governor of the Do-minion of New Zealand, in exercise of the aforesaid powers and authorities, doth hereby declare that it is his intention to grant in fee-simple the area of Crown land described in the First Schedule hereto in exchange for the fee-simple of the area of land described in the Second Schedule.

FIRST SCHEDULE.

DESCRIPTION OF CROWN LAND AUTHORIZED TO BE EXCHANGED.

ALL that parcel of land in the Southland Land District, containing by admeasurement 20 acres, more or less, being Sectaining by admeasurement 20 acres, more or less, being Sec-tion 2 of Block VIII, Centre Hill Survey District. Bounded towards the north-west by a public road, 1200 links; towards the east by Section 20 of Block VIII aforesaid, 2531-7 links; towards the south and west by Section 5 of said Block VIII, 590-6 links and 2116-4 links respectively: be all the aforesaid linkages more or less: as the same is delineated on the plan marked L. and S. 1912/1302, deposited in the Head Office, Department of Lands and Survey, at Wellington, and thereon coloured yellow.

SECOND SCHEDULE.

DESCRIPTION OF LAND TO BE OBTAINED IN EXCHANGE THEREFOR.

ALL that parcel of land in the Southland Land District, containing by admeasurement 20 acres, more or less, being Sec-tion 2 of Block IX, Centre Hill Survey District. Bounded towards the north by Section 3, Block IX, aforesaid 2447

links; towards the east by a reservation I chain wide adjoining the Oreti River; towards the south by said Section 3, 2947 links; towards the west by Section 3 aforesaid, 625 links, and by a public road, 100 links: be all the aforesaid links, and by a public road, 100 links: be all the allocated linkages more or less: excepting a strip of land 1 chain wide intersecting same, which is not included in the aforemen-tioned area: as the same is delineated on the plan marked L. and S. 1912/1302, deposited in the Head Office, Depart-ment of Lands and Survey, at Wellington, and thereon coloured red coloured red.

As witness the hand of His Excellency the Governor, this twenty-eighth day of November, one thou-sand nine hundred and twelve.

H. D. BELL, For Minister of Lands.

Changing the Purpose of Portion of a Reserve in the Town of Shannon, Wellington Land District.

ISLINGTON, Governor.

WHEREAS the provisions and requirements of the seventh section of the Public Provision seventh section of the Public Reserves and Domains VV seventh section of the Public Reserves and Domains Act, 1908, have been duly complied with in respect of the land described in Part II of the Schedule hereto: And whereas notices in the *Gazette* have been duly published for four consecutive weeks, and laid before Parliament, as pro-vided by the said section of the said Act: And whereas no resolution of either House of Parliament has been passed that such House does not concur in the intention declared in any such notice : Now, therefore, I, John Poynder Dickson-Poynder, Baron

Now, therefore, I, John Poynder Dickson-Poynder, Baron Islington, the Governor of the Dominion of New Zealand, in pursuance and exercise of the powers and authorities con-ferred upon me by the Act aforesaid, do hereby change the specific purpose of the portion of the reserve described in Part II of the Schedule hereto from that named in Part I to that named in Part III of the said Schedule.

SCHEDULE.

PART I.

Description and Purpose of Original Reserve.

ALL that area in the Wellington Land District, containing by admeasurement 1 rood, more or less, being Section No. 232, Town of Shannon.

Set apart as a site for a post and telegraph office by sec-tion 27 of the Reserves and other Lands Sale, Disposal, and Enabling and Public Bodies Empowering Act, 1901.

PART II.

Description of Portion of Reserve the Purpose of which is hereby changed.

hereby changed. All that area in the Wellington Land District, containing by admeasurement 30.3 perches, more or less, being part of Section No. 232, Town of Shannon. Bounded towards the north-west by Plimmer Terrace, 75.76 links; towards the north-east by the other part of Section No. 232, 250 links; towards the south-east by Section No. 230, 75.76 links; and towards the south-east by Section No. 233, 250 links : be all the aforesaid linkages more or less: as the same is deline-ated on the plan marked L. 52152/38, deposited in the Head Office, Department of Lands and Survey, at Wellington, and thereon bordered red. PART III.

PART III.

Purpose to which Portion of Reserve changed.

Site for a public library and reading-room.

As witness the hand of His Excellency the Governor, this twenty-ninth day of November, one thou-sand nine hundred and twelve.

H. D. BELL For Minister of Lands.

Trustees for the Hunterville Public Cemeteries appointed.

ISLINGTON, Governor

IN pursuance and exercise of the powers and authorities vested in me by the fourth section of the Cemeteries Act, 1908, I, John Poynder Dickson-Poynder, Baron Islington, the Governor of the Dominion of New Zealand, do hereby appoint

PATRICK SHEEHY and ALEXANDER HOWIE WILSON

to be Trustees, in the place of Martin Tierney and Allan Stephen Brooker, left the district, to provide for the mainten-

ance and care of the Hunterville and Hunterville (Poukiore) Public Cemeteries, in conjunction with Alexander Grant Simpson, Frederick Marshall, Robert Dalziell, Sydney Arthur Robert Mair, and Thomas Andrew Duncan, previously appointed.

> As witness the hand of His Excellency the Governor, this twenty-seventh day of November, one thousand nine hundred and twelve.

> > H. D. BELL For Minister of Lands.

Postmasters' appointed to take and receive Statutory Declarations.

PURSUANT to the authority conferred upon me by the two-hundred-and-eighty-eighth section of the Justices of the Peace Act, 1908, I, John Poynder Dickson-Poynder, Baron Islington, the Governor of the Dominion of New Zealand, do hereby notify and declare that the persons set out in the Schedule hereto, being persons hold-ing the office of Postmaster under the Post and Telegraph Act, 1908, at the places set opposite their names in the said Schedule, are authorized to take and receive statutory declarations under the two-hundred-and-eighty-eighth sec-tion of the Justices of the Peace Act, 1908. tion of the Justices of the Peace Act, 1908.

SCHEDULE.

ERNEST HENRY HUBBARD		Pipiroa. Rawerawe. Ngatea. Kerepehi. Patetonga. Waitakaruru.
WILLIAM PETERS	••••••	Waitakaruru.

As witness my hand, this thirtieth day of Novem-ber. one thousand nine hundred and twelve.

ISLINGTON, Governor.

Trustee of Western Taieri Drainage District appointed.

Department of Internal Affairs,

Wellington, 28th November, 1912. IS Excellency the Governor has been pleased, in terms of section 10 of the Land Drainage Act, 1908, to appoint

WILLIAM THOMSON

to be a Trustee of the Western Taieri Land Drainage District.

H. D. BELL, Minister of Internal Affairs.

Chief Clerk, Registrar General's Office, appointed.

Department of Internal Affairs,

Wellington, 28th November, 1912. H IS Excellency the Governor has been pleased to appoint appoint

WILFRID WULSTAN COOK, Esq.,

to be Chief Clerk of the Registrar-General's Office on and from 1st November, 1912.

H. D. BELL. Minister of Internal Affairs.

Member of Opotiki and Waioeka Domain Board appointed.

Department of Lands and Survey,

Wellington, 28th November, 1912. IS Excellency the Governor has, in pursuance of section 41 of the Public Reserves and Domains Act, 1908, been pleased to appoint

JOHN WILLIAM GORDON

to be a member of the Opotiki and Waioeka Domain Board, in the place of William Heard, deceased.

H. D. BELL,

For Minister of Lands.

Member of the Wangapeka Domain Board appointed.

Department of Lands and Survey,

Wellington, 28th November, 1912. III IS Excellency the Governor has, in pursuance of section 41 of the Public Reserves and Domains Act, 1908, been pleased to appoint HENRY SAMUEL GAINSFORD

to be a member of the Wangapeka Domain Board, in the place of William Henry Phillips, who has resigned. H. D. BELL

For Minister of Lands.

District Surveyor in the Department of Lands and Survey appointed.

Department of Lands and Survey,

Wellington, 25th November, 1912. H IS Excellency the Governor has been pleased to appoint appoint

HUBERT EARLE GIRDLESTONE

to be a District Surveyor in the Department of Lands and Survey, as from the 1st day of December, 1912.

H. D. BELL. For Minister of Lands.

Cadet in the Department of Lands and Survey resigned.

Department of Lands and Survey, Wellington, 29th November, 1912. TIS Excellency the Governor has been pleased to accept the resignation of

HAROLD PERCY FOUGERE

as a Clerical Cadet in the Department of Lands and Survey, as from the 27th day of December, 1912.

H. D. BELL, For Minister of Lands.

Appointment of Inspectors under the Slaughtering and Inspection Act, 1908.—Notice No. 1672.

Department of Agriculture, Industries, and Commerce, Wellington, 3rd December, 1912. IS Excellency the Governor has been pleased to appoint the undermentioned officers of the Departappoint the undermentioned officers of the Depart-ment of Agriculture, Industries, and Commerce to be Inspectors for the purposes of the Slaughtering and Inspection Act, 1908, the appointments to date from the 12th November, 1912:--

HENRY WHYTE,

John Milne, James Gibb Johnston.

W. F. MASSEY,

Minister of Agriculture and of Industries and Commerce.

Appointment of an Inspector and Grader under the Dairy Industry Act, 1908.—Notice No. 1673.

Department of Agriculture, Industries, and Commerce, Wellington, 4th December, 1912. IS Excellency the Governor has been pleased to HIS appoint

EBNEST BEATSON

to be an Inspector and Grader for the purposes of the Dairy Industry Act, 1908 (temporary appointment); the appoint-ment to date from 5th November, 1912.

W. F. MASSEY, Minister of Agriculture, and of Industries and Commerce.

Inspector of Factories appointed.

Wellington, 4th December, 1912. IS Excellency the Governor has been pleased to appoint appoint

Constable WILLIAM CHARLES WAUGH

to be an Inspector under the Factories Act, 1908. The appointment is dated the 28th day of November, 1912. W. F. MASSEY,

Minister of Labour.

appoint

Member of Licensing Committee appointed.

Department of Justice, Wellington, 30th November, 1912. IS Excellency the Governor has been pleased to

JOHN LAMBIE

to be a member of the Licensing Committee for the Dis-trict of Selwyn.

A. L. HERDMAN, Minister of Justice.

Clerks of Magistrates' Courts appointed.

Department of Justice. Wellington, 4th December, 1912. IS Excellency the Governor has been pleased to appoint

Constable WILLIAM CHARLES WAUGH

to be Clerk of the Magistrate's Court at Papakura, from the 9th day of November, 1912, vice Constable L. Read, transferred; and

Constable Donald Shaw

to be Clerk of the Magistrate's Court at Porangahau, from the 11th day of November, 1912, vice Constable C. C. King, transferred.

A. L. HERDMAN Minister of Justice.

Cadets appointed.

Government Insurance Department, Wellington, 27th November, 1912. "IS Excellency the Governor has been pleased to appoint

ERIC JOHN MCINTOSH, FRANCIS JAMES TWISS, and WILLIAM ROSS MCCULLOCH,

to be Cadets in the Government Insurance Department; the appointments to date from 4th July, 1912, 24th July, 1912, and 12th August, 1912, respectively.

F. M. B. FISHER, Minister in Charge, Government Insurance Department.

Clerical Cadet appointed.

Public Works Department, Wellington, 30th November, 1912. H IS Excellency the Governor has been pleased to appoint appoint

JOHN BELL KERR TAYLOR

to be a Clerical Cadet in the Public Works Department, as from the 10th July, 1912.

W. FRASER, Minister of Public Works.

Clerical Cadet appointed.

Public Works Department, Wellington, 30th November, 1912. IS Excellency the Governor has been pleased to appoint

PREMIER SEDDON ROTHWELL

to be a Clerical Cadet in the Public Works Department, as from 2nd August, 1912.

W. FRASER, Minister of Public Works.

Appointment of Accountant.

Department of Tourist and Health Resorts, Wellington, 3rd December, 1912. IS Excellency the Governor has been pleased to appoint

JAMES HERBERT BARR

to be Accountant to the Department of Tourist and Health Resorts; the appointment to date from the 1st November, 1912.

R. HEATON RHODES.

Licenses of Native Interpreters revoked.

Native Department, Wellington, 28th November, 1912. weilington, 28th November, 1912. IS Excellency the Governor has been pleased to revoke the licenses granted to the licenses granted to

JOHN KORAKO RINI, of Raetihi, and HENRY TE REIWHATI VERCOE, of Rotorua,

authorizing them to act as Interpreters under the Native Land Act, 1909; and also to remove the said John Korako Rini and Henry te Reiwhati Vercoe from their offices as Interpreters under the said Act.

W. H. HERRIES, Native Minister.

Regulations made under the Pharmacy Act, 1908.

Department of Internal Affairs,

THE following regulations, made by the Pharmacy Board of New Zealand, having been approved by His Excel-lency the Governor in Council, are published in accordance with the Pharmacy Act, 1908.

H. D. BELL, Minister of Internal Affairs.

REGULATIONS.

REGULATIONS. WHEREAS by the Pharmacy Act, 1908 (No. 143), it is enacted that the Pharmacy Board of New Zealand may from time to time make regulations for the purpose of generally carrying the said Act into effect, provided that no such regulation shall have any effect until it shall have been approved by the Governor in Council and published in the *Gazette*: Now, therefore, the said Board, in pursuance of the provisions of the said Act, doth hereby make the additional regulations following, that is to say:—

Recognition of Certificates and Diplomas of Competency.

32A. The Pharmacy Board of New South Wales and the Council of the Pharmaceutical Society of Western Australia shall be recognized under section 27 (b) of the Pharmacy Act, 1908; provided, however, that such recognition shall only extend in the case of certificates and diplomas of com-petency issued by the said Board and Council after the 31st day of March, 1912, to certificates and diplomas of competency issued after examination by the said Board and Council.

Council. 328. The Pharmacy Board of Queensland shall be re-cognized under section 27 (b) of the Pharmacy Act, 1908; provided, however, that such recognition shall only extend to certificates and diplomas of competency issued after examination by the said Board. 329. The recognition of certificates and diplomas of com-

examination by the said board. 32c. The recognition of certificates and diplomas of com-petency by the foregoing regulations provided for shall only extend to certificates and diplomas of competency held by persons registered and entitled to practise in the State in which the same were issued, and resident in the Dominion of Nam Zacland of New Zealand.

The foregoing additional regulations were made and passed at a meeting of the Pharmacy Board of New Zealand held at Wellington, this 8th day of November, 1912.

FRED. CASTLE, President. ABTHUE HOBSON, Members of the said GEO. BAGLEY, Board. CHAS. W. NIELSEN, Registrar.

Approved. ISLINGTON, Governor.

Approved in Council.

J. F. ANDREWS, Clerk of the Executive Council. 29th November, 1912.

By-law of Frankton Town Board confirmed under the By-laws Act, 1910.

Department of Internal Affairs,

Wellington, 2nd December, 1912. THE following certificate has been executed on the sealed copy of the general by law made by the Frankton Town Board on the 9th day of August, 1912. H. D. BELL, Minister of Internal Affairs.

CERTIFICATE OF CONFIRMATION.

In pursuance of the By-laws Act, 1910, I hereby confirm the above written general by-law of the Frankton Town Board, and declare that the same came into force on the 17th day of August, 1912. Dated this 2nd day of December, 1912.

H. D. BELL,

Minister of Internal Affairs.

Resolution made by the Council of the Borough of Te Aroha.

The Treasury

Wellington, 30th November, 1912. THE following resolution, made by the Te Aroha Borough Council, is published in accordance with the provisions of the Local Bodies' Loans Act, 1908.

J. ALLEN Minister of Finance.

BOROUGH OF TE ABOHA.

Resolution making Special Rate.

In pursuance and exercise of the powers vested in it in that behalf by the Local Bodies' Loans Act, 1908, and the Local Bodies' Loans Amendment Act, 1910, the Te Aroha Borough Council hereby resolves as follows: That, for the purpose of providing the interest and other charges on a loan of £5,500, authorized to be raised by the Te Aroha Borough Council, under the above-mentioned Act, for the purpose of extending and enlarging (including a refund to the district fund of the sum of £1,000 already expended in extension-work) the electric-light works of the Borough of Te Aroha, the said Te Aroha sum of £1,000 already expended in extension-work) the electric-light works of the Borough of Te Aroha, the said Te Aroha Borough Council hereby makes and levies a special rate of 8½ d. per pound upon the rateable value (upon the basis of annual value) of the rateable property of the Borough of Te Aroha; and that such special rate shall be an annual-recurring rate during the currency of such loan, and be payable yearly on the 1st day of July in each and every year during the currency of such loan, being a period of twenty years, or until the loan is fully paid off.

Certificate.

The foregoing resolution was duly proposed, seconded, and carried at a meeting of the Te Aroha Borough Council held on Wednesday, the 27th day of November, 1912.

R. L. Somers

Mayor. F. W. WILD,

Town Clerk.

Resolution made by the Council of the County of Matamata,

The Treasury

Wellington, 4th December, 1912. THE following resolution, made by the Matamata County Council, is published in accordance with the pro-visions of the Local Bodies' Loans Act, 1908, and its amendment.

J. ALLEN. Minister of Finance.

MATAMATA COUNTY COUNCIL.

Resolution making Special Rate.

In pursuance and exercise of the powers vested in it in that behalf by the Local Bodies' Loans Act, 1908, and its amend-

- Patetere boundary ; Gordon-Waharoa Road ;
- (3.) Matamata to the junction Hot Springs Road, towards (3.) Matamata to function hot springs Road, towards Turanga-o-Moana Creamery;
 (4.) Arawa Street, Matamata Creamery to the railway-crossing, southern end of township;
 (5.) Mr. J. Pohlen's corner to the Mangawhero Creamery;
 (6.) Peria Road; and

- Station Road

(1.) Station Road— the Matamata County Council hereby makes and levies a special rate of 9/16 of a penny in the pound upon the rateable value of all the rateable property of the Matamata Riding, Matamata County, comprising the whole of the rateable area within the Matamata Riding: and that such special area within the Matamata Riding: and that such special rate shall be an annual-recurring rate during the currency of such loan, and be payable yearly on the 1st day of August in each and every year during the currency of such loan, being a period of thirty-six years and a half, or until the loan is fully paid off, the rate of interest to be 5 per cent., with a sinking fund of 1 per cent. It is proposed to pay out of the loan the cost of raising the loan and the first half-year's interest. interest.

I hereby certify that the above is a true copy of a resolution passed at a properly constituted meeting of the Mata-mata County Council held on the 27th day of November, 1912

> S. LEWIS. County Clerk.

Cambridge, 28th November, 1912.

Resolutions made by the Council of the Borough of Lower Hutt.

The Treasury

Wellington, 4th December, 1912. THE following resolutions, made by the Lower Hutt Borough Council, are published in accordance with the provisions of the Local Bodies' Loans Act, 1908, and its amendment.

J. ALLEN, Minister of Finance.

LOWER HUTT BOROUGH COUNCIL.

£2,230 Loan for Drainage, &c.—Resolution making an levying a Special Rate of 6/133 of a Penny in the Pound. &c.-Resolution making and

In pursuance and in exercise of the powers vested in it in that behalf by the Local Bodies' Loans Act, 1908, and its amendments, and of all other powers and authorities enabling it in that behalf, the Lower Hutt Borough Council hereby resolves as follows: That, for the purpose of providing for it in that behalf, the Lower Hutt Borough Council hereby resolves as follows: That, for the purpose of providing for the payment of interest, sinking fund, and other charges on the loan of £2,230, anthorized to be raised by the said borough, under the above-mentioned Act, for the following purposes—for expenditure necessary for the construction and provision of sewage drainage in the northern portion of Main Street, Park Avenue, Old Military Road, Fry's Lane, and Hautana Street; manhole-covers and fixing in the western drainage system; two pent-stocks; centrifugal pumps and fittings at septic tanks; spares for new pump, and case; extending the shafting in pumping-station; shed for pump; starter for engines, and air-compressor; new artesian wells, and contingencies—the said Lower Hutt Borough Council hereby makes and levies a special rate of 6/133 of a penny in the pound sterling on the rateable value (on the basis of the unimproved value) of all rateable property within the Borough of Lower Hutt, the boundaries of which are gazetted in the New Zealand Gazette of the 29th day of January, 1891; and that such special rate shall be an annually recurring rate during the currency of such loan, and be payable yearly on the 1st day of April in each and every year during the currency of such loan, being a period of thirty-six years and a half, or until the loan is fully paid off. We hereby certify that the foregoing resolution was duly off

We hereby certify that the foregoing resolution was duly passed this 25th day of November, 1912, as provided by section 4 (1) of the Local Bodies' Loans Amendment Act, 1910.

Given under the common seal of the Mayor, Councillors, and Burgesses of the Borough of Lower Hutt in the presence of-

E. P. BUNNY Mayor. M. J. HODGINS. Councillor. PERCY R. PURSER, Town Clerk.

LOWER HUTT BOROUGH COUNCIL.

£1,270 Loan to increase the Capacity of the Water-reservoir.----Resolution making and levying a Special Rate of 1/38 of a Penny in the Pound.

In pursuance and in exercise of the powers vested in it in that behalf by the Local Bodies' Loans Act, 1908, and its amendbehalf by the Local Bodies' Loans Act, 1908, and its amend-ments, and of all other powers and authorities enabling it in that behalf, the Lower Hutt Borough Council hereby resolves as follows: That, for the purpose of providing for the pay-ment of interest, sinking fund, and other charges on the loan of £1,270, authorized to be raised by the said borough, under the above-mentioned Act, for the following purpose—for expenditure necessary to increase the capacity of the water-reservoir—the said Lower Hutt Borough Council hereby makes and levies a special rate of 1/38 of a penny in the pound sterling on the rateable value (on the basis of the unimproved value) of all rateable property within the Borough of Lower Hutt, the boundaries of which are gazetted in the New Zealand Gazette of the 29th day of January, 1891; and New Zealand Gazette of the 29th day of January, 1891; and that such special rate shall be an annually recurring rate during

No. 88

the currency of such loan, and be payable yearly on the lst day of April in each and every year during the currency of such loan, being a period of thirty-six years and a half, or until the loan is fully paid off. We hereby certify that the foregoing resolution was duly passed this 25th day of November, 1912, as provided by section 4 (1) of the Local Bodies' Loans Amendment Act, 1910

1910.

Given under the common seal of the Mayor, Councillors, and Burgesses of the Borough of Lower Hutt in the presence of—

E. P. BUNNY, Mayor. M. J. Hodgins, Councillor. PERCY R. PURSER, Town Clerk.

Resolutions made by the Council of the Borough of Petone.

The Treasury,

Wellington, 4th December, 1912. THE following resolutions, made by the Petone Borough Council, are published in accordance with the pro-visions of the Local Bodies' Loans Act, 1908, and its amendment.

J. ALLEN, Minister of Finance.

PETONE BOROUGH COUNCIL.

Resolution making Special Rate.—The Petone Waterworks Loan, 1912, of £2,000.

In pursuance and exercise of the powers vested in it in that behalf by the Local Bodies' Loans Act, 1908, the Petone Borough Council hereby resolves as follows: That, for the purpose of providing the interest, sinking fund, and other charges on a loan of £2,000, authorized to be raised by the Petone Borough Council, under the above-mentioned Act, for the purpose of making payments of moneys advanced for the purchase of Native lands, for the repayment of moneys advanced for the fencing of the waterworks reserve, and for improvements in the waterworks main pipe-line, the Petone Borough Council hereby makes and levies a special rate of Borough Council hereby makes and levies a special rate of 1/16 of a penny in the pound upon the rateable value (on the basis of the unimproved value) of all rateable property in the Eastern Petone Special-rating Area, as set out and defined by resolution of the Council passed on the 13th day of June, 1912, and as shown on a duly authenticated roll of the aforesaid area; and that such special rate shall be an annual-recurring rate during the currency of such loan, and be payable yearly on the 30th day of June in each and every year during the currency of such loan, being a period of five years, or until the loan is fully naid off.

we hereby certify that the above is a true copy of a resolu-tion passed by the Petone Borough Council on the 26th day of November, 1912.

J. W. McEwan, Mayor. W. J. GARDNER, Town Clerk.

PETONE BOROUGH COUNCIL.

Resolution making Special Rate.—The Petone Borough Town Clock Loan, 1912, of £600.

In pursuance and exercise of the powers vested in it in that behalf by the Local Bodies' Loans Act, 1908, the Petone Borough Council hereby resolves as follows: That, for the purpose of providing the interest, sinking fund, and other charges on a loan of £600, authorized to be raised by the said Petone Borough Council under the above more incred charges on a loan of £600, authorized to be raised by the said Petone Borough Council, under the above-mentioned Act, for the purpose of providing a clock and chimes to be placed in the tower of the Municipal Buildings, Petone, the said Petone Borough Council hereby makes and levies a special rate of 1/56 of a penny in the pound upon the rateable value (on the basis of the unimproved value) of all the rate-able property in the Eastern Petone Special-rating Area, as set out and defined by a resolution of the Council passed on the 13th day of June, 1912, and as shown on the duly authenticated roll of the aforesaid area; and that such special rate shall be an annual-recurring rate during the currency of such loan, and be pavable yearly on the 30th currency of such loan, and be payable yearly on the 30th day of June in each and every year during the currency of such loan, being a period of five years, or until the loan is fully paid off.

We hereby certify that the foregoing is a true copy of a resolution passed by the Petone Borough Council on the 26th day of November, 1912.

J. W. McEwan, Mayor. W. J. GARDNER, Town Clerk.

PETONE BOROUGH COUNCIL.

Special Rate.-The Petone New Hutt Resolution making Bridges Loan, 1912.

IN pursuance and exercise of the powers vested in it in that behalf by the Local Bodies' Loans Act, 1908, the Petone Borough Council hereby resolves as follows: That, for the purpose of providing the interest, sinking fund, and other charges on a loan of £5,500, authorized to be raised by the Petone Borough Council, under the Pubile Works Act, 1908, and under the above-mentioned Act, by special order, for the purpose of providing the amount necessary to enable the Petone Borough Council to comply with an order made by the Governor by Warrant under his hand dated the 22nd day of April, 1912, and duly gazetted on the 9th day of May, 1912, by which the said Council was ordered to pay certain moneys and perform certain works in connection with the construction of bridges over the Hutt and Waiwetu Rivers, and the approaches thereto, the said Petone Borough In pursuance and exercise of the powers vested in it in that with the construction of bridges over the Hutt and Waiwetu Rivers, and the approaches thereto, the said Petone Borough Council hereby makes and levies a special rate of ¹/₂d. in the pound upon the rateable value (on the basis of the un-improved value) of all rateable property in the Borough of Petone; and that such special rate shall be an annual-recurring rate during the currency of such loan, and be pay-able yearly on the 30th day of June in each and every year during the currency of such loan, being a period of five years, or until the loan is fully paid off. We hereby certify that the foregoing is a true copy of a resolution passed by the Petone Borough Council on the 26th day of November, 1912. J. W. McEWAN,

J. W. McEwan, Mayor. W. J. GARDNER, Town Clerk.

Resolution made by the Council of the County of Akaroa.

The Treasury

Wellington, 4th December, 1912. THE following resolution, made by the Akaroa County Council, is published in accordance with the provi-sions of the Local Bodies' Loans Act, 1908, and its amendment.

J. ALLEN, Minister of Finance.

AKAROA COUNTY COUNCIL.

Resolution making Special Rate.—Loan of £1,200.—Onawe Flat Road Wharf and Shed Special-rating Area.

Flat Road Wharf and Shed Special-rating Area. In pursuance and exercise of the powers vested in it in that behalf by section 4 of the Local Bodies' Loans Amendment Act, 1910, the Akaroa County Council hereby resolves as follows: That, for the purpose of providing the instalments in respect of principal and interest and also the other charges on a loan of £1,200, authorized to be raised by the Akaroa County Council, under the Local Bodies' Loans Act, 1908, and its amendments, for the completion of the Flat Road Wharf and Shed at Onawe Peninsula, between Duvauchelle and Barry's Bay, the said Akaroa County Council hereby makes and levies a special rate of 1/9 of a penny in the pound upon the rateable value of all rateable property in the Onawe Flat Road Wharf and Shed Special-rating Area. The boundaries of the said special-rating area are as fol-lows: Commencing on the 1-chain reserve above high-water mark, at the south-east corner of Rural Section 2114; thence

lows: Commencing on the 1-chain reserve above high-water mark, at the south-east corner of Rural Section 2114; thence north-easterly by the south-east boundary of said section to the old Okain's Road; thence north-easterly by that road to its junction with the new Okain's Road at the north-east corner of Rural Section 9481; thence following the new Okain's Road to its junction with the Summit Road; thence in a generally westerly direction following the bound-ary-lines dividing the Akaroa and Wainui Road District on the one side, and the Okain's Bay and Pigeon Bay Road Districts on the other side, to the Purau Track on the old Pigeon Bay Saddle; thence in a westerly direction following the Summit Road to its junction with the main Little River coach-road at the north-west corner of Rural Section 14417; coach-road at the north-west corner of Rural Section 14417; thence southward by the boundary-line dividing the Akaroa and Wainui Road District and the Wairewa County to the

|No. 88

north-west corner of Rural Section 21799; thence southerly by the western boundary of that section to the road known as Wilson's Road; thence southerly by that road to the south-west corner of Rural Section 21421; thence north-easterly by the south boundary of that section to Rural Section 20212; thence southerly by the western boundary of that section to its south-west corner; thence easterly by the southern boundary of Rural Sections 20212, 12138, and 9990 to the south-east corner of the last-named section; thence northerly by the eastern boundary of Rural Section 9990 to Rural Section 10088; thence easterly by the southern boundary of Rural Section 10088 to the north-west corner of Rural Section 7418; thence southerly by the western boundary of that section to its south-west corner; thence easterly along the southern boundary of Rural Section 7418 to its south-east corner; thence northerly by its eastern boundary to the southern boundary of Rural Section 5216; thence easterly by that boundary to the south-west corner of Rural Section 5216; thence northerly to the south-west corner of Rural Section 5215; thence easterly by the southern boundary of that section to the old French Farm Road; thence northerly by that road to the south-west corner of Rural Section 4561; thence easterly by the southern bound-ary of that section to the 1-chain reserve above high-water mark; and thence by that reserve and including Rural Sec-tions 728 and 26442 on the Onawe Peninsula to the starting-point. And that such special rate shall be an annual-recurring point.

And that such special rate shall be an annual-recurring And that such special rate shall be an annual-recurring rate during the currency of such loan, in addition to that already struck for the original loan, and be payable yearly on the 1st day of May in each and every year during the currency of such loan, being a period of thirty-six years and a half, or until the loan is fully paid off. I hereby certify that the foregoing resolution was duly made and passed at a properly constituted meeting of the Akaroa County Council held at Duvauchelle on the 27th day of November, 1912.

November, 1912. Dated at Duvauchelle this 27th day of November, 1912.

JOHN BRUCE. Chairman, Akaroa County Council.

Result of Poll for Proposed Loan.

The Treasury, Wellington, 29th November, 1912. THE following notice, received from the Mayor of the Borough of Wanganui, is published in accordance with the provisions of the Local Bodies' Loans Act, 1908.

J. ALLEN,

Minister of Finance.

WANGANUI BOROUGH COUNCIL.

Notice under Section 13 of the Local Bodies' Loans Act, 1908. I HEREBY publicly notify that at the poll taken on the 20th day of November, 1912, on the proposal of the Wanganui Borough Council to borrow the sum of £30,000 for the following purposes, namely :---

The extension and improvement of the gas service of the said borough in the manner or directions following— that is to say, by the providing and installing of two new purifiers, the erection and completion of a gas-holder, the laying of high-pressure mains, the improve-ment and extension of the retort-house, and the installing of vertical retorts and the providing of additional mains, service pipes, and meters-

motor more manded . the following

the tonowing votes	were record	····	·				
•	Borough Council Chambers.	Keith Street.	Wesleyan Schoolroom, Aramoho.	Total.			
For the proposal .	. 273	39	25	337			
Against the propos	al 202	37	61	30 0			
Informal	. 8	••	2	10			
I therefore declare the proposal carried.							

Dated this 25th day of November, 1912.

C. E. MACKAY, Mayor.

Result of Poll for Proposed Loan.

The Treasury

Wellington, 4th December, 1912. THE following notice, received from the Chairman of the Omaka Road Board, is published in accordance with the provisions of the Local Bodies' Loans Act, 1908.

J. ALLEN, Minister of Finance.

OMARA ROAD BOARD.

Notice of Result of Poll on Loan.

In the matter of the Road Boards Act, 1908, and of the Local Bodies' Loans Act, 1908, and of the New Zealand State-guaranteed Advances Act, 1909, and the Acts amending the same.

I HEREBY give notice that at a poll of the ratepayers of the Omaka Road Board District taken on the proposals of the Omaka Road Board for raising a special loan of £3,000 for the following purposes :-

- (1.) The amount of the Board's share in connec-£ 1.450
- with the proposed bridge across the Opawa River at or near the northern end of Grove 800 Road
- (3.) The construction of a bridge across the Utuwai Creek on the Redwood Pass Road 600
- (4.) For construction of bridge or culvert over creek near H. D. Vavasour's sheep-yards, Red-wood Pass Road 150

£3,000

The number of votes recorded for the proposal was 140; the number of votes recorded against the proposal was 8; total number of votes recorded, 148.

And as the total number of valid votes recorded for the proposal exceeds three-fifths of the total number of valid votes recorded at the poll, I declare the said proposal to be carried.

Dated this 28th day of November, 1912.

R. J. BELL, Chairman of the Omaka Road Board.

Subsidies to Public Libraries.

Education Department, Wellington, 14th October, 1912. N OTICE is hereby given that the sum of £4,000 has been voted by Parliament for distribution to public libraries.

The distribution will take place on the 3rd February, 1913, and no claim will be entitled to consideration that shall not have been sent in in due form and received by the Secretary for Education, Wellington, on or before the 25th January, 1913.

January, 1913. 1. A library to be entitled to a subsidy must be public in the sense of belonging to the public, and of not being under the control of an association, society, or club whose mem-bership is composed of a section of the community only, and if within a borough it must be open to the public free of charge. The receipts for the year from subscriptions and donations must not have been less than £2, exclusive of moneys received from endowments, or from Govern-ment, or from Borough or County Councils, or for special building purposes, or as rent, hire, or consideration for the use of any room, or building, or land belonging to the institution, in respect of none of which will subsidy be allowed. The net proceeds of concerts, lectures, or other entertainments on behalf of the current expenses of ther library will be regarded as voluntary contributions. A subsidy will not be given to more than one library in the same town. same town.

same town. 2. In the division of the vote a nominal addition of £25 will be made to the amount of the income of each library derived from subscriptions, donations, and rates, and the vote will be divided according to the amounts thus augmented; but no library will receive credit for a larger income than £75—that is, in no case will the augmented amount on which distribution is based exceed £100.

3. The whole of the subsidy must be expended without delay in the purchase of books for the library.

delay in the purchase of books for the library. 4. Application to share in the distribution must be by means of a statutory declaration by the Chairman, or Secretary, or Treasurer of the institution on behalf of which it is made, and must be accompanied by a statement of the receipts and expenditure of the institution for the year ending on the 31st day of December, 1912; and such declaration must be on the form provided for the purpose, which form shall be as follows :--

DECLARATION.

I, [Name], of [Place of abode], [Occupation], do solemnly and sincerely declare that I am Chairman [or Secretary, or Treasurer] of the [Name of institution]; that during the year ending on the 31st day of December, 1912, the

pence; from the subscriptions of the Multicipal Cor-porations Act, 1908, pounds shillings and pence; from the subscriptions of members, pounds shillings and pence; and from voluntary contributions other than members' sub-scriptions, pounds shillings and pence; that the library is public in the sense of belong-ing to the public, and is not under the control of an association, society, or club whose membership is com-posed of a section of the community only; that the in-formation hereinafter furnished by me in the appendix hereto is correct in every particular; that the abstract of accounts is a true statement of the receipts and ex-penditure of the institution for the year herein specified; that the whole of the subsidy received during the year was expended in the purchase of books for the library; [and that by the rules of the library it is open to the public free of charge]. of charge].

And I make this solemn declaration conscientiously be-lieving the same to be true, and by virtue of the Justices of the Peace Act, 1908.

[Signature.]

, this day of , 191 , Justice of the Peace [or Solicitor, Declared at before me-or Notary Public].

[Here affix and cancel a stamp at 2s. 6d.]

[Norg.—The words relating to last year's subsidy and to free admission may be struck out if they are not appli-cable. The words in brackets are not part of the form, but indicate matter to be inserted or substituted.]

Copies of the form of application may be obtained from the Secretary for Education, Wellington, and from the Secretary of any Education Board.

J. ALLEN. Minister of Education.

Meetings of the Taranaki Land Board.

Department of Lands and Survey,

Wellington, 27th November, 1912. IS Excellency the Governor has, in pursuance of sec-tion 48 (a) of the Land Act, 1908, approved of the meetings of the Taranaki Land Board being held at 10 o'clock a.m. at the District Lands and Survey Office, New Plymouth, on Thursday, 16th January, 20th February, 13th March, 17th April, 15th May, 19th June, 17th July, 21st August, 18th "September, 16th October, 20th November, and 18th December during the year 1913.

H. D. BELL. For Minister of Lands.

Authorizing the Laying-off of Logan Street, in the Town of Hewitt, of a Width of not less than 66 ft.

Department of Lands and Survey, Wellington, 3rd December, 1912.

IN pursuance of the power and authority conferred upon me by section 15 of the Land Act, 1908, I hereby autho-rize the laying-off of Logan Street, in the Town of Hewitt, Hawke's Bay Land District, of a width of not less than 66 ft. instead of 99 ft.

H. D. BELL, For Minister of Lands.

Authorizing the Laying-off of Oxford Street, in the Town of Te Puke Extension No. 7, of a Width of not less than 66 ft.

Department of Lands and Survey,

Wellington, 3rd December, 1912. IN pursuance of the power and authority conferred upon me by section 15 of the Land Act, 1908, I hereby autho-rize the laying-off of Oxford Street, in the Town of Te Puke Extension No. 7, Auckland Land District, of a width of not less than 66 ft. instead of 99 ft.

[•] H. D. BELL, For Minister of Lands.

Appointing Thursday as the Statutory Closing-day in the Havelock Town District.

THEREAS by section 17 of the Shops and Offices Act. VV 1908, it is enacted that the result of every poll taken in any separate or combined district under the authority of that section shall be notified to the Minister of Labour in the manner therein provided, and the Minister shall thereupon appoint the day determined by the result of such poll as the statutory closing-day for that district: And whereas the Clerk of the Town District of Havelock has notified to me that the result of the poll taken in the Town District of Have-lock is in favour of Thursday as the statutory closing-day in that town district.

lock is in favour of Thursday as one sectory closing any in that town district: Now, therefore, in exercise of the powers in this behalf conferred on me by the said section 17, I, William Ferguson Massey, the Minister of Labour, do hereby appoint Thursday as the statutory closing-day in the Havelock Town District. Dated at Auckland this 26th day of November, 1912.

W. F. MASSEY,

Minister of Labour.

This notice takes effect from the 1st day of June, 1913, and continues in force until another day is appointed by a similar poll (section 17 (11)).

Varied Notice fixing Closing-hours of Hairdressers' and Tobac-conists' Shops in the Borough of Invercargill under the Shops and Offices Act.

WHEREAS a requisition in writing, signed by a majority of the occupiers of all the hairdressers' and tobac-conists' shops in the Borough of Invercargill, has been for-warded to me, desiring that all such shops within the borough shall be closed in the evening of working-days as follows : From Monday, 16th December, 1912, to Friday, 10th Janu-ary, 1913, at 9 p.m. : And whereas the Invercargill Borough Council has certified that the signatures to such requisition represent a majority

And whereas the Invercargill Borough Council has certified that the signatures to such requisition represent a majority of the occupiers of all the hairdressers' and tobacconists' shops within the Borough of Invercargill : Now, therefore, I, William Ferguson Massey, Minister of Labour, in pursuance of section 25 of the Shops and Offices Act, 1908, do hereby direct that, from and after the 16th day of December, 1912, all such shops in the Borough of Inver-cargill shall be closed in accordance with such requisition. The notice gazetted on 22nd October, 1908, fixing the closing-hours of all such shops is hereby varied accordingly. Dated at Wellington this 4th day of December, 1912.

W. F. MASSEY, Minister of Labour.

Notice fixing Closing-hours of Sellers of Electrical Goods and Appliances Shops in the City of Wellington under the Shops and Offices Act.

WHEREAS a requisition in writing, signed by a majority of the occupiers of all the sellers of electrical goods and appliances shops in the City of Wellington, has been forwarded to me, desiring that all such shops within the city shall be closed in the evening of working-days as follows: On four days of the week, not later than 6 p.m.; on one day of the week, not later than 1 p.m.; on one day of the week, not later than 10 p.m. : And whereas the Wellington City Council has certified that

And whereas the Weinington City Council has certified that the signatures to such requisition represent a majority of the occupiers of all the shops of the sellers of electrical goods and appliances within the City of Wellington : Now, therefore, I, William Ferguson Massey, Minister of Labour, in pursuance of section 25 of the Shops and Offices Act, 1908, do hereby direct that, from and after the 9th day of Decombers 1012 cill wells charge in the City of Wellington in the section 25 of the Shops and Offices

of December, 1912, all such shops in the City of Wellington shall be closed in accordance with such requisition. Dated at Wellington this 4th day of December, 1912.

W. F. MASSEY, Minister of Labour.

Notice fixing Closing-hours of all Shops in the Borough of Dannevirke under the Shops and Offices Act.

WHEREAS a requisition in writing, signed by a majority of the occupiers of all shops, except tobacconists, fruiterers, fish, chemists, confectioners, refreshment-rooms, and bakers in the Borough of Dannevirke, has been forwarded to me, desiring that all such shops within the borough shall be clearly a state of the s

And whereas the Dannevirke Borough Council has certified that the signatures to such requisition represent a majority of the occupiers of all shops within the Borough of Dannevirke :

Now, therefore, I, William Ferguson Massey, Minister of Labour, in pursuance of section 25 of the Shops and Offices Act, 1908, do hereby direct that, from and after the 9th

day of December, 1912, all shops except tobacconists,

fuiterers, fish, chemists, confectioners, refreshment-rooms, and bakers in the Borough of Dannevirke shall be closed in accordance with such requisition. Dated at Wellington this 4th day of December, 1912.

W. F. MASSEY,

Minister of Labour.

Notice to Mariners No. 138 of 1912.

Marine Department, Wellington, N.Z., 22nd November, 1912. THE following Notices to Mariners, received from the Hydrographic Office, Washington, D.C., United States, America, are published for general information.

F. M. B. FISHER.

HAWAIIAN ISLANDS.

OAHU.—SOUTH-WEST COAST.—BARBERS POINT LIGHT.— CHARACTERISTIC CHANGED.—Referring to Notice to Mariners No. 28 (2190) of 1912, further notice is given that on 1st September, 1912, the characteristic of Barbers Point light, south-west coast of Oahu Island, Hawaian Islands, was changed from fixed white to flashing white, showing 1 group of 2 flashes every 5 seconds—thus, flash 0·1 second, eclipsed 1·1 seconds; flash 0·1 second, eclipsed 3·7 seconds. The illuminant was changed from oil to incandescent oil vapour, and the new light has a luminous power of about 70.000 candles. OAHU.-SOUTH-WEST COAST.--BARBERS Point LIGHT.

70.000 candles

Approx. position : Lat. 21° 17' 58" N., long. 158° 6' 32" W.

BRITISH COLUMBIA,

STRAIT OF GEORGIA.-GALIANO ISLAND.-PORLIER PASS STRAIT OF GEORGIA.—GALIANO ISLAND.—POBLIFER PASS RANGE FRONT LIGHT.—ARC OF VISIBILITY INCREASED.—The Canadian Government has given notice that the limits of the arc of visibility of Porlier Pass Range Front light, Galiano Island, have been increased, the light now being visible east-ward of the line of range over an arc of 68° from 196° 30' to 264° 30'.

Approx. position : Lat. 49° 0' 32" N., long. 123° 35' 5" W.

Note.—This rock will be known as Pybus Rock.
Approx. position: Lat. 48° 0' 52 N., long. 125 35 5 W.
VANCOUVER ISLAND. — CORDOVA CHANNEL. — ROCK RE-PORTED.—The Canadian Government has given notice that Commander Henry Pybus, R.N.R., master of the yacht "White Cloud," reports having struck a rock of small ex-tent, with a least depth of 4 ft. over it, surrounded by depths of from 3 to 5 fathoms, in Cordova Channel, east coast of Vancouver Island, on the bearings— Zero Rock beacon, 119°. Mount Douglas, summit, 178°.
Note.—This rock will be known as Pybus Rock. Approx. position: Lat. 48° 32′ 48″ N., long. 123° 20′ 56″ W.

Approx. position: Lat. 45 52 45 N., iong. 125 20 56 W. CHATHAM SOUND.—HUDSON BAY PASS.—ROCK REFORTED. —The Canadian Government has given notice that a rock of small extent, with a least depth of 2 ft. over it, surrounded by deep water thickly marked by kelp, has been discovered in the eastern portion of Hudson Bay Pass, Chatham Sound, British Columbia, in (approximately) latitude 54° 30' 21" N., longitude 130° 48' 30" W. H.O. Charts Nos. 527, 904, and 1583. U.S. Coast Survey Charts Nos. U, 7002, and 8002. H.O. Publication No. 96, The Coast of British Columbia, 1907. nage 548.

1907, page 548.

CALIFORNIA.

SAN LUIS OBISPO LIGHT.—CHANGE IN CHARACTERISTIC.— On 10th September, 1912, the characteristic of San Luis Obispo light, California, was changed to flashing white every 20 seconds.

Approx. position : Lat. 35° 9' 39" N., long. 120° 45' 37" W.

SAN FRANCISCO BAY .-- RINCON POINT .-- INCREASED DEPTH OVER ROOKS.—BUAY.—RINCON FOINT.—INCREASED DEPTH over Rooks.—BUAY. TO BE DISCONTINUED.—Information has been received that the two rocks lying 500 and 900 yards respectively eastward from the Pacific Mail Dock, Rincon Point, San Francisco Bay, California, have been removed to a least depth of 35 ft. at the mean of the lower low waters. The inner of the two rocks is marked by a red-and-black haricontally stringed num have mad the outer one by a red.

horizontally striped nun buoy, and the outer one by a red-and-black horizontally striped gas-buoy. About 15th October, 1912, both the above buoys will be discontinued.

Approximate position of Rincon Point : Latitude 37° 47' 30" N., longitude 122° 23' 8" W.

Notice to Mariners No. 140 of 1912.

Marine Department, Wellington, N.Z., 28th November, 1912. REFERRING to Notice to Mariners No. 132 of 1912, the following further notice has been received from the Minister for Communications, Tokyo, Japan, and is published for general information.

F. M. B. FISHER.

JAPAN.

Reillumination of Kottoi Lighthouse. NOTICE is hereby given that the light at Kottoi Lighthouse, Toyora, Province of Nagato, which was temporarily dis-continued, is now shown as before.

COUNT HAYASHI TADASU, Minister of State for Communications. Tokyo, 30th September, 1912.

Notice to Mariners No. 142 of 1912.

CASTLEPOINT LIGHT .- EAST COAST, NORTH ISLAND.

Marine Department, Wellington, N.Z., 4th December, 1912. N OTICE is hereby given that on or about Wednesday, 1st January, 1913, a second-order incandescent light will be exhibited from a white lighthouse on Castlepoint. The light will be a group flashing light with three white flashes every 45 seconds. The arc of visibility will cover approxi-mately 180° from about N. 12° E. (magnetic) to S. 12° W. The height of light is 170 ft., and should be visible for a distance of 194 miles.

distance of 191 miles. Charts, &c., affected : Admiralty Charts Nos. 2528 and 1212 ; "New Zealand Pilot," eighth edition, 1908, Chapter iv, page 137.

F. M. B. FISHER.

Defining River and Extended-river Limits for Timaru.

IN pursuance and exercise of the power and authority conferred upon me by section 189 of the Shipping and Seamen Act, 1908, I, Francis Marion Bates Fisher, Minister of Marine, do hereby define the Timaru limits within which restricted-limit steamships and ships propelled by gas, oil, fluid, electricity, or any mechanical power other than steam, and to which restricted-limits certificates are issued, may ply to be those set forth herein, and I do divide such limits into river and extended-viver limits

ply to be those set form herein, and I do divide such limits into river and extended-river limits. *River Limits*.—Inside the Timaru Breakwater. *Extended-river Limits*.—Within a radius of three miles from the outer end of the Southern Breakwater. *Extended-river Limits for Fishing-boats only*.—Within a radius of twenty miles from the Breakwater.

As witness my hand, at Wellington, this 29th day of November, 1912.

F. M. B. FISHER.

Bonus for the Production of Quicksilver.

Mines Department, Wellington, 18th April, 1912. N OTICE is hereby given that a bonus of fourpence (4d.) per pound will be paid on the production of the first one hundred thousand pounds weight (100,000 lb.) of good marketable retorted quicksilver, free from all impurities, from any mine in New Zealand, on the following conditions, that is to say :-

from any mine in New Zealand, on the following conditions, from any mine in New Zealand, on the following conditions, that is to say:--1. That at least one-third of the quantity is produced on or before the 31st March, 1914, and the remaining two-thirds on or before the 31st March, 1915. 2. No bonus will be payable until the whole of the one hundred thousand pounds (100,000 lb.) of quicksilver has been produced as stipulated to the satisfaction of an officer to be appointed by the Minister of Mines, and on whose certificate alone the Bonus will be paid. 3. In the event of more than one person producing the required quantities of quicksilver before the dates named, inquiry will be made by the officer above referred to, when, if it is found that each applicant is equally entitled to a bonus, the amount will be divided in proportion to the quantities produced by each applicant, but in no case shall any bonus be paid until at least one hundred thousand pounds (100,0001b.) of quicksilver has been produced in the aggregate. JAMES COLVIN.

JAMES COLVIN, Minister of Mines.

Education Board of the District of Marlborough.—Election of Member to fill Extraordinary Vacancy.

HEREBY notify that the election of a member of the Board, representing the Eastern Ward, to fill the extra-ordinary vacancy caused by the retirement of Mr. R. A. Storey resulted as follows :-

Alexander Mackay Alexander Mackay ... Joseph William Humphreys... •• .. 47

The number of valid votes recorded was 74, and the number of invalid votes 4.

I therefore declare ALEXANDER MACKAY a duly elected member of the Marlborough Education Board.

E. S. HYLTON, Returning Officer.

Education Office,

Blenheim, 19th November, 1912.

Deputy Registrars of Marriages, &c., appointed.

Registrar-General's Office,

Wellington, 4th December, 1912. Weilington, 4th December, 1912. T is hereby notified that the undermentioned persons have been appointed to be the Deputies of the Registrars of Marriages and of Births and Deaths for the district set respectively opposite their names, viz. :--

Name.			District.
ALBERT EDWARD FORDHAM		••	Wyndham.
ALEXANDER THOMAS ENNIS		••	Malvern.
AUGUSTUS EDWARD BRAITHV	VAITE	••	Carterton.
	F. W .	MANSI	FIELD,

Registrar-General

The Industrial Conciliation and Arbitration Act, 1908 .--Notice of Proposed Cancellation of Registry.

Department of Labour, Wellington, 4th December, 1912.

NOTICE is hereby given that, pursuant to an application in that behalf made to me by the Auckland Slaughter-men's Industrial Union of Workers, registered number 587, situated at Auckland, and in exercise of the powers in this behalf conferred upon me by section 21 of the Industrial Conciliation and Arbitration Act, 1908, it is my intention to cancel the registration of that industrial union after the expiration of six weeks from the date of the publication of this notice in the *Gazette*, unless in the meantime cause is shown to the contrary.

JOHN LOMAS. Registrar of Industrial Unions.

The Industrial Conciliation and Arbitration Act, 1908 .---Notice of Proposed Cancellation of Registry.

Department of Labour. Wellington, 4th December, 1912.

Weilington, 4th December, 1912. N OTICE is hereby given that, pursuant to an application in that behalf made to me by the Canterbury Slaugh-termen's Industrial Union of Workers, registered number 227, situated at Christchurch, and in exercise of the powers in this behalf conferred upon me by section 21 of the Industrial Conciliation and Arbitration Act, 1908, it is my intention to cancel the registration of that industrial union after the ex-piration of six weeks from the date of the publication of this notice in the *Gazette* unless in the meantime cause is shown notice in the Gazette, unless in the meantime cause is shown to the contrary.

JOHN LOMAS, Registrar of Industrial Unions.

Minister's Decisions under Customs Duties Act.

Department of Trade and Customs, Wellington, 4th December, 1912. T is hereby notified for public information that the Hon. the Minister of Customs has decided to interpret the Customs Duties Act in relation to the undermentioned articles as follows :--

NOTE.-"Not otherwise enumerated " appears as n.o.e.; "other kinds" as o.k.; "articles and materials suited only for, and to be used solely in, the fabrication of goods in the Dominion" as a. & m.s. Articles marked thus + are revised decisions.

			Rate of Duty.			
Record.	Goods.	Classification under Tariff, and Item No.	General Tarifi.	Preferential Surtax on Foreign Goods,		
12/2106	"Ambrew," concentrated extract for making beer	As brewers' sundries n.o.e. (74)	20 per cent.	10 per cent.		
12/2194	Anvils, circular saw A. & m.s., viz. :—	As blacksmiths' anvils (364)	Free	10 per cent.		
12/1585	McNeil's or similar stamped manhole doors for the manufacture of boilers	As a. & m.s. (482)	Free.	}		
12/2086	Boots, half-knee, miners' lace-up, of india- rubber, with leather soles	As gum-boots (458)	Free.			
12/2082	Brass tubing, polished and plated, for manu- facture of milking-machines	As manufactured articles of metal n.o.e. (183)	20 per cent.	10 per cent.		
12/2117	Cone classifier, for separating larger pieces of quartz from smaller, claimed as gold- saving machinery		20 per cent.	10 per cent.		
12/2237	Engine, oil, "Presto-lite" self-starter for	As part of oil-engine (385)	Free	20 per cent.		
12/2159	Fishing-stockings, indiarubber	As sporting requisites n.o.e. (127)	20 per cent.	10 per cent.		
12/2209	Keys, spare, claimed as fittings for bags, portmanteaux, &c.	As manufactured articles of metal n.o.e. (183)	20 per cent.	10 per cent.		
12/2056	Ladles, for steel-casting	As manufactured articles of metal n.o.e. (183)	20 per cent.	10 per cent.		
†12/2040	Medals for presentation or competition in New Zealand, if sent or supplied by a parent body abroad to branches in the Dominion	As Humane Societies' and other similar medals (398)	Free.			
12/2028	Motor-vehicle, mileage-recorder for, even if built into chassis	As manufactured articles of metal n.o.e. (183)	20 per cent.	10 per cent.		
12/2203	Oil, "Detro-Japan," in vessels capable of containing one gallon or more		6d. the gal.	$1\frac{1}{5}$ d. the gal.		
12/2203	Oil, "Detro - Japan," in vessels having a lesser capacity than one gallon	As oil (211)	20 per cent.			
†12/2236	Scientific apparatus, viz. : Compasses, pocket, having nickel cases or cases of the base-metals, and not being watch-chain pendants	As scientific apparatus (288)	Free.			
12/2053	Dynamometer, for testing draught of ploughs)				

NOTE.-M.O. 997: "Bicycle motor-engines to include speed-gear . . . unless actually built into back wheels." revised decision. See decision on page 119, Tariff Book.

This is a

W. B. MONTGOMERY, Secretary of Customs.

[No. 88

The Patents, Designs, and Trade-marks Act, 1911.—Applica-tion for Restoration of Lapsed Patent under Section 22.

NOTICE is hereby given that Charles Henry Edmund Hope-Johnstone, formerly of Aramoho, Wanganui, New Zealand, Factory-manager, but now residing at Tuhi-karamea, Auckland, New Zealand, Farmer, has made appli-cation for the restoration of the patent granted to him for an invention for "An improvement in preparing milk for food," numbered 23412, and bearing date the 1st September, 1907, which expired on the 1st September, 1911, owing to the non-payment of the prescribed renewal fee. Any person may, on or before the 17th December, 1912, give

Any person may, on or before the 17th December, 1912, give notice at the Patent Office of opposition to the restoration. Such notice must be in duplicate, in the prescribed form,

set forth the particular grounds of objection, and be accom-panied by a stamp for the fee of 10s.

J. C. LEWIS, Registrar.

CROWN LANDS NOTICES.

Pastoral Run in Otago Land District liable to Forfeiture.

District Lands and Survey Office, Dunedin, 30th November, 1912.

I near, 30th November, 1912. I N pursuance of section 251 of the Land Act, 1908, notice is hereby given to the occupier of the undermentioned pastoral run that the pastoral license thereof is liable to forfeiture, and that if the rent overdue thereon, with the full amount of the penalty, be not paid within three months after the date of the insertion of this notice in the *Gazette*, the license will be declared forfeited.

SCHEDULE.

OTAGO LAND DISTRICT.

License No.	Section.	Block.	Survey District.	Licensee.	County.
1302	16	x	Teviot	Robert John Wilson	Tuapeka.

E. H. WILMOT, Commissioner of Crown Lands.

Pastoral Run in Southland Land District for License for Public Auction.

District Lands and Survey Office, Invercargill, 4th December, 1912. N OTTICE is hereby given that the under-mentioned pastoral run will be offered for license by public auction at the District Lands and Survey Office, Invercargill, at 11 a.m. on Thursday, the 27th day of February, 1913, under the provisions of the Land Act, 1908.

SCHEDULE.

SOUTHLAND LAND DISTRICT.

Pastoral Run under Part VI of the Land Act, 1908.

RUN No. 396, Class A, Wallace County: Area, 7,300 acres; upset annual rental, £80; term, twenty-one years from 1st March, 1914. (National endowment.) Possession will be given on the 1st March, 1914. The following provisional valuation of improvements is published for the information of intending purchasers, but must be taken as approximate only, as the final valuation has to be made in accordance with section 244 of the Land Act, 1908, at least three months before the avviry of the

Act, 1908, at least three months before the expiry of the present licenses

Run No. 396.-Three miles boundary-fences, half-cost, £72; one mile subdivisional fences, £48: total, £120.

Locality and Description of Run.

The run is situated in the Takitimo Survey District. About 4,000 acres are hilly and mountainous country, being fairly well grassed with silver and snow tussock; the balance (3,300 acres) is flat, undulating, and hilly, covered with stunted fern and tutu, and is of little value in its present

state, but is capable of improvement by cultivation and the sowing of grasses. Height above sea-level varies from 900 ft. to 4,600 ft. Situated about thirty-nine miles from Tuatapere Railway-station and thirty-two miles from Moss-burn Railway-station by fair roads.

Full particulars may be ascertained and plans obtained at this office.

G. H. M. McCLURE, Commissioner of Crown Lands.

Pastoral Run in Marlborough Land District for License by Public Auction.

District Lands and Survey Office, Blenheim, 3rd December, 1912. N OTICE is hereby given that the undermentioned pastoral run will be offered for license by while with N run will be offered for license by public auction at the District Lands and Survey Office, Blenheim, at 11 o'clock a.m. on Thursday, the 23rd January, 1913, under the pro-visions of the Land Act, 1908.

SCHEDULE.

MARLBOROUGH LAND DISTRICT .--- SOUNDS COUNTY .--- GORE SURVEY DISTRICT.

Class A.

Run No.	No. Area. Term.		Upset Annual Rental.			
94	A. R. P. 1,590 0 0	21 years	£ s. d. 87 10 0			

Weighted with £749, valuation for improvements consisting of house, outbuildings, approaches and garden, water-supply, wool-shed, yards, fencing, slip for launch, and pasture or surface sowing.

LOCALITY AND DESCRIPTION.

Known as Cape Jackson Run; all hill country, most of which is covered by kohikohi and other light bush and scrub, mixed with a dense growth of kiekie in places. The soil is fairly good, and good healthy sheep-country, and will carry grass well. The south-eastern end is high and rough, but there is a fair proportion of native and exotic grasses towards the cape where the scrub has been burnt off. Height from sea-level to about 900 ft. There is little or no flat from sea-level to about 900 ft. There is little or no flat land; the access is by sea; landing can generally be effected in calm weather. Possession will be given on 1st March, 1913.

SPECIAL CONDITIONS.

The Crown reserves a right to resume such portion of

Run No. 94 as may be found necessary for lighthouse purposes, together with a right of access thereto. On any such resumption the rent payable under the license shall be abated proportionately on an area basis, and the licensee shall be entitled to compensation (assessed by arbitration) for permanent improvements effected by him on the land so resumed.

W. H. SKINNER, Commissioner of Crown Lands.

Land in Nelson Land District for Disposal under Section 131 of the Land Act, 1908.

District Lands and Survey Office, Nelson, 27th August, 1912. Notice is hereby given, in pursuance of section 326 of the Land Act, 1908, that the undermentioned land will be disposed of to the holder of adjoining land, under section 131 of the said Act, on or after Thursday, the 12th day of December, 1912.

SCHEDULE. NELSON LAND DISTRICT.

Section.	Block.	District.	Area.
35	XV	Oparara	A. R. P. 30 0 27

F. A. THOMPSON, Commissioner of Crown Lands. **Dec.** 5.

THE NEW ZEALAND GAZETTE.

Lands in Wellington Land District forfeited.

Department of Lands and Survey, Wellington, 3rd December, 1912. NorticE is hereby given that the leases and licenses of the undermentioned lands having been forfeited by resolution of the Wellington Land Board, the said lands have thereby reverted to the Crown under the provisions of the Land Act, 1908.

SCHEDULE.

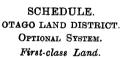
WELLINGTON LAND DISTRICT.

Tenure.	Lease No.	Section. Block.		District.	Formerly held by	Reason for Forfeiture.
L.S.R.L.	43	84	vIII	Belmont (Normandale Settlement)	E. M. Bevan	Non-compliance with condi tions of lease.
I.F.O.R.P.		2a	II	Hunua .	H. A. Morris	D'11
T.R.L	22	2	I		Man M. M	
	89	6	VII		O T Comb	<i>b</i>
1.F.O.R.P.		25	IX		T. T. 37. 1 1	* · · · ·
T.R.L	64	133	Î		W D W	"
L.S.L.P.	194	114	xiii	Belmont (Maungaraki Settlement)	W. P. West	"
L.S.R.L.	44	83	VIII	(Normandale Settlement)		~
V.H.R.L.	29	31	• • • • •	Ohakune Village Settlement	Unve Hogg	"
T.R.L	104	2	Ϋ́Ι	Horonito West Momentin	F. G. Baker	n″
L.S.R.L.	58	5	1	Horopito West Township	C. G. Larson	Rent in arrear.
				Hawtrey Settlement	T. P. Greer	Non-compliance with condi- tions of lease.
T.R.L	100	7	V	Horopito West Township	E. S. Russell	Rent in arrear.
"	103	9	VI		A. Larson	
V.H.R.L	5	29			P. Clearkin	"
	81	16			() Shoudy	"
	107	16	X	" Village Settlement	V. Coldstream	Own request.
	143	9	XVI		T 36 1	Rent in arrear.
T.R.L	93	111	x	Raetihi Township	T) T 117'11'	
V.H.R.L.	32	34		Ola harma TTilla a Gatti	R. J. Williamson C. R. Eddie	Own request.
T.R.L	77	20	vi			Rent in arrear.
"	59	4	VIII		Mrs. Hilda Organ	Improvements in arrear.
		-		"	J. Kinnaird	Rent and improvements in arrear.
R.L	7	5	XII	Whirinaki	A. O. Abbott	T
	20	3	I	Manganui	A. Bullock	
F.R.L	96	14, 18	III		J. D. Low	Non-payment of rent.
D.R.P	900	2	I		D. O'Shea	Non-residence.
	1074	5	XIII	Kaitieke	A. Mepham	At selector's request.
F.R.L	9	12	VI		A. W. Organ	Non-residence.

W. F. MASSEY Minister of Lands.

Lands in Otago Land District for Disposal under the Provisions of the Land Act, 1908.


District Lands and Survey Office, Dunedin, 6th November, 1912. N OTICE is hereby given, in pursuance of section 326 of the Land Act, 1908, that the undermentioned lands will be disposed of under the provisions of the said Act on Tuesday, the 11th day of February, 1913.



	L' W SU-CLUSS LIUIU.											
Section.	Block,	, Агев.			ash chas 1 Pri		Occupation with Right of Purchase: Half-yearly Rent.		cht e:	Renewable Lease: Half-yearly		: rly
	CLUT	HA COUNT	¥.—-	Wood	LANI	s St	JRVE	r Di	STR	ICT.		
26	III		Р. .5	£ 60				s. 10			8. 4	
		ł	Reni	WABL	ьL	EASE	c.					
		8	ecor	nd-cla	88 L	Lana	ł.					
	ī	·····	1			1						
Sect	tion	Block.		Area.		Car	ital '	Valu	e. I	Ren		
BRI	ICE COU	'nty Ci	LARE Mini	ndon ing D	SUI	RVEY NCT.	Dı	STRI	ст.	0	TAC	10
-	A. B. P. £ s. d. £ s. d. 69 VI 52 0 34 30 0 0 0 12 0 Weighted with £7 10s., valuation for hut.											
VINCENT COUNTY LOWEB HAWEA SURVEY DISTRICT OTAGO MINING DISTRICT.												
	0, 12, 4A	IV		63			10 (0 0		4	4	0
E. H. WILMOT, Commissioner of Crown Lands.												

Crown Land in Auckland Land District for Disposal under Parts II and III of the Land Act, 1908.

District Lands and Survey Office, Auckland, 15th October, 1912. N OTICE is hereby given, in pursuance of section 326 of the Land Act, 1908, that the undermentioned land will be disposed of under Parts II and III of the said Act on or after Friday, the 18th day of January, 1918.



Section.	Block.	Area.
7	VIII	A. R. P. 215 1 27

H. M. SKEET, Commissioner of Crown Lands.

Crown Land in Auckland Land District for Disposal under Section 128 of the Land Act, 1908.

District Lands and Survey Office, Auckland, 19th November, 1912. N OTICE is hereby given, in pursuance of section 326 of the Land Act, 1908, that the undermentioned land will be disposed of under section 128 of the said Act on or fifther Friday, the 28th day of Echanger 1012 after Friday, the 28th day of February, 1913.

AUCKLAND LAND DISTRICT .- WHANGAPE SURVEY DISTRICT.

Section.	Block.	Area.
414	II	A. B. P. 14 3 24

H. M. SKEET, Commissioner of Crown Lands.

No. 88

Lands in Southland Land District for Sale or Selection.

District Lands and Survey Office,

District Lands and Survey Office, Invercargill, 13th November, 1912. N OTICE is hereby given, in pursuance of section 326 of the Land Act, 1908, that the undermentioned lands are open for sale or selection under the provisions of the said Act; and applications will be received at the District Lands and Survey Office, Invercargill, up to 4 o'clock p.m. on Wednesday, the 26th day of February, 1913.

SCHEDULE.

SOUTHLAND LAND DISTRICT.

Section.	Block.	Area.	Cash Purchase: Total Price.	Occupation with Right of Purchase: Half-yearly Rent.	Renewable Lease: Half-yearly
			ST-CLASS LANI		
		outhiand Cor	nty.—Oterami	ka Hun dr ed	
	•				
8			р. £ в. d. 3 500 0 0		
8		A. R. F 199 2 8	U U	£ s. d. 12 10 0	
8	XI	A. R. F 199 2 8 SEC	2. £ s.d. 3 500 0 0	£ s. d. 12 10 0 nd.	£ s.d. 10 0 0

G. H. M. McCLURE, Commissioner of Crown Lands.

Kauri Timber in Auckland Land District for Sale by Public Auction.

District Lands and Survey Office, Auckland, 15th November, 1912. OTICE is hereby given, in terms of the Land Act, 1908, and regulations thereunder, that the undermentioned kauri timber will be offered for sale by public auction at the District Lands and Survey Office, Auckland, at 12 o'clock noon on Thursday, 12th December, 1912, subject to the terms and conditions stated herein and any other special conditions mentioned at time of sale.

SCHEDULE.

AUCKLAND LAND DISTRICT .- WAITEMATA COUNTY. Section 16, Waitakere Parish (Education Reserve).

16 GREEN, 3 dry, and 2 scorched kauri-trees, containing ap-proximately 90,285 sup. ft. (standing measurement).

Distinguishing brand, thus : F

Upset price : £136. Time for removal : One year.

Conditions.

1. Intending purchasers are expected to visit the locality, and to satisfy themselves in every particular on all matters relating to the sale.

2. The right is reserved to the Commissioner of Crown Lands to withdraw from sale the above lot of timber either before or during the time of sale.

before or during the time of sale. 3. The aforementioned quantity, quality, and kind as to the said timber shall be taken as sufficiently accurate for the purpose of this sale, and no contract for purchase shall be voidable, nor shall the successful purchaser be entitled to any abatement in price, by reason of the said timber being of less quantity, quality, and kind than as stated herein or in any advertisement having reference to the said timber, nor shall any extra sum be claimed by the Crown if the said quantity of timber is found to be in excess of that stated herein

any extra sum be chained by the Crown if the said quantity of timber is found to be in excess of that stated herein. 4. The quantity stated is standing measurement, and only those trees bearing the special distinguishing brand stated are included in this sale.

5. Should any dispute arise as to boundaries, the decision of the Commissioner of Crown Lands shall be final.

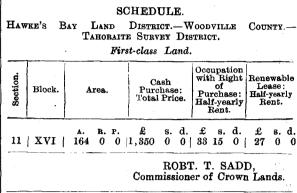
6. In the event of Crown Lands shall be mail. 6. In the event of the above lot not being disposed of, application may be received and dealt with at any time within six months from the date of sale (unless previously formally withdrawn), providing, however, that the amount offered is not less than the upset price stated herein. 7. The lot herein described is submitted for sale subject to the final acceptance of the highest bid by the Minister of Lands.

Lands.

Plans and conditions of sale may be seen at the Waitakere Post-office or at the above office.

H. M. SKEET, Commissioner of Crown Lands. Land in Hawke's Bay Land District open for Sale or Selection.

District Lands and Survey Office, Napier, 6th November, 1912. NoTICE is hereby given, in pursuance of section 326 of the Land Act, 1908, that the undermentioned land is open for sale or selection; and applications will be received at this office up to 4 o'clock p.m. on Wednesday, the 12th day of February, 1913.



Land in Nelson Land District for Disposal under Section 326 of the Land Act, 1908.

District Lands and Survey Office

Nelson, 17th September, 1912. Nelson, 17th September, 1912. NOTICE is hereby given, in pursuance of section 326 of the Land Act, 1908, that Section 9, Block III, Lewis Survey District, containing 511 acres, will be subdivided and opened for selection on renewable lease on or after Thursday, the 19th day of December, 1912.

F. A. THOMPSON, Commissioner of Crown Lands.

Land to be disposed of under Section 140 of the Land Act, 1908.

Department of Lands and Survey, Invercargill, 11th October, 1912. N OTICE is hereby given, under section 326 of the Land Act, 1908, that the land mentioned in the Schedule hereto will be disposed of under the provisions of section 140 of the said Act on or after Thursday, the 23rd day of January, 1913.

SCHEDULE.

SOUTHLAND LAND DISTRICT .- SOUTHLAND COUNTY .- TOWN

Section.	Block.		Area.			
			Δ.	в.	Р	
1	IX	1	2	8	11	

G. H. M. McCLURE, Commissioner of Crown Lands.

Pastoral Run in Canterbury Land District for License by Public Auction.

District Lands and Survey Office, Christchurch, 18th November, 1912. N OTICE is hereby given that the undermentioned pas-toral run will be offered for license by public auction at the District Lands and Survey Office, Christchurch, at 11 o'clock a.m. on Thursday, the 9th January, 1913, under the provisions of the Land Act, 1908.

SCHEDULE.

CANTERBURY LAND DISTRICT.

Class A.

PASTORAL Run No. 242, Block III, Teviotdale Survey Dis-trict, Waipara County; 445 acres 1 rood; upset annual rental, £112; term of lease, ten years. Weighted with £24, for about 60 chains of old fencing. The run consists of deep gullies and wide spurs, which could be ploughed. Portion has been roughly grassed, and in its present state would pasture about 440 sheep, but with cultivation would carry more cultivation would carry more."

C. R. POLLEN,

Commissioner of Crown Lands.

Town Lands in Westland Land District for Selection on Renewable Lease.

District Lands and Survey Office, Hokitika, 13th November, 1912.

HOKITIKA, 13th November, 1912. NOTICE is hereby given that the undermentioned lands IN are open for selection on renewable lease under the provisions of the Land Act, 1908; and applications will be received at the District Lands and Survey Office. Hokitika, up to 4 o'clock p.m. on Tuesday, the 17th day of December, 1912.

The ballot for the sections for which there is more than one applicant will be held at the District Lands and Survey Office, Hokitika, on Wednesday, the 18th day of December, 1912, at 2.30 o'clock p.m.

SCHEDULE.

WESTLAND	Land	DISTRICTBOROUGH	OF	Runanga.
		Town Land.		1

Section.	Block.	Ar	ea.	 Capital V	alue/	Hali Re	-yea	rly 1.
			D	 e	d	6	9	a

ing of a house, clearing, and fencing.

*1 | X | 0 1 1 | 80 0 Weighted with £1, valuation for clearing. 0 0 | 2 0 0

Weighted with £1, valuation for dearing. *2 | X | 0 1 1 | 70 0 0 | 1 15 0 Runanga is situated adjacent to the State Coal-mine, four miles from Greymouth, with which it is connected by railway. The whole of the streets in the township have been formed and gravelled. * National endowment land.

H. D. M. HASZARD, Commissioner of Crown Lands.

Village homestead Allotments in Runanga Village Settlement, Westland Land District, for Selection on Renewable Lease.

District Lands and Survey Office,

District Lands and Survey Office, Hokitika, 26th November, 1912. N OTICE is hereby given that the undermentioned village-homestead allotments are oren for selection on renewable lease, under the provisions of the Land Act, 1908; and applications will be received at this office up to 4 o'clock p.m. on Tuesday, the 14th day of January, 1913. The ballot for the allotments for which there is more than one applicant will be held on Wednesday, the 15th day of January, 1913, at 2.30 o'clock p.m.

SCHEDULE.

WESTLAND LAND DISTRICT. - BOROUGH OF RUNANGA. LAND MINING DISTRICT. - NATIONAL ENDOWMENT LAND.-RUNANGA VILLAGE SETTLEMENT.

First-class Land.

Section.	Block.	Area.	Capital Value.	Half-yearly Rental.
18 19 1	XL XL [″] III	A. R. P. 0 1 0 0 1 0 0 1 1	$\begin{array}{cccccccccccccccccccccccccccccccccccc$	$\begin{array}{cccccccccccccccccccccccccccccccccccc$

Weighted with $\pounds 2$, valuation for improvements consisting of clearing. Full particulars may be ascertained and plans obtained

at this office. H. D. M. HASZARD

Commissioner of Crown Lands.

Lands in Otago Land District for Disposal under the Provisions of the Land 4ct, 1908.

District Lands and Survey Office, Dunedin, 22nd October, 1912. Duncdin, 22nd October, 1912. N OTICE is hereby given, in pursuance of section 326 of the Land Act, 1908, that the undermentioned lands will be disposed of under the provisions of the said Act on Tuesday, the 11th day of February, 1913.

SCHEDULE. OTAGO LAND DISTRICT.

]		Optic	DNAL	Sys	TEM.	Occi	ipat	ion			,
Section.	Block.	rea.	Cash Purchase : Total Price.				of Purchase : Half-yearly Rent.			Renewable Lease: Half-yearly Rent.		
1			Seconi	-CLA	ss :	Lani						
	Clutha	Coun	ty.—G	lenor	nari	u Su	rvey	Di	stri	ict.		
		A.	R. P.	£		d.		8.	d.			
21 & 22	V	133	2 0	70	0	0		15_{-}	0		8	0
33 39	VI	$\frac{141}{226}$	$\begin{smallmatrix} 0 & 35 \\ 2 & 3 \end{smallmatrix}$	90 120	0	0	$\frac{2}{3}$		0	12	16 8	0
	Clut	ha C	ounty	Rin	m s	Surne	w D	istr	ict.	,		
20	XIV	206	3 0	140		0	•	10	0	2	16	0
21	"	186	$0\ 15$	100	0	0		10	0	2	0	0
29	"	176	2 24	190	0	0	4	15	0	3	16	0
			Renew	WABLI	- -	EASE				,		
Section	В	lock.		Area.		Can	ital V	รมบ	e I	falf	-yea	rly
						Cup.				Re	ntai	l .
Tuap	eka Con	unty.			h S	Surve		listr	ict.		0ta	go _
30		IV	A.	в. 1 33		£ 13	s. 00	d. 0		${f \pounds }{2}$	s. 12	d C
			SECON	D-CLA	ss	Lani) .					
Lake	County	. — U		akat ing L			ey L	lista	rict	. —	Ota	go
27	l	I	47	2 2			0 0	0	1	0	12	0
Vincen	t Coun	ty. —		Wan ing I			vey i	Dist	ric	t. —	- Ot	ağı
1	1	11	1.)			1	~ ~		1		~	
$17_{\text{A}}, 20, 22$	21,	ĪV	}86	10	0	87	00	0		17	8	C
	Clutha	Coun	ty. = 0	Heno	mar	ru Sı	rvey	Di	stri	ict.		
*46, 47, 49	48,	II	140) 1	10	80	0	0	ł	1	12	0
10		* 2	ationa	l endo	wm	ient l	and.					
			First	-CLAS	s L	AND.						
Тиар	eka Co	unty.	— Gree Villag				y Di	stri	ct.	I	Ieri	ot
	(Villa	ge-bom	lestes	d A	llot	meni	ts.)				
42		IV	1	0 2		· 10	-	0		0	4	0
		"	. 1			3		0	i	0	്പ	0
54 55		"	$\frac{2}{2}$	32	4 28	50 50				1	0	0
55		"	2	31		4					18	ő
55 56	1			3 8	- C	4					16	ŏ
55		" •	2									Ó
55 56 57 58 59		*	2	1	4	4					18	
55 56 57 58 59 60		, , , , ,	2 2	1 1 1	.6,	50	0	0		1	0	0
55 56 57 58 59			2	1	.6 , 15	50 40) 0	0 0		1 0		
55 56 57 58 59 60			2 2 2	1 1 1	.6 , 5 E	50 40) 0) 0 W	0 0 [LN		1 0 T,	0 16	0 0

District Lands and Survey Office, Nelson, 25th November, 1912. NOTICE is hereby given, in pursuance of section 326 of the Land Act, 1908, that the undermentioned land will be disposed of to the holders of adjoining land, under the provisions of section 131 of the said Act, on or after Friday, the 28th day of February, 1913.

SCHEDULE.

NELSON LAND DISTRICT.

Section.	Block.	Survey District.	Ares.			
24	x	Whangamoa	A. R. P. 50 0 0			

F. A. THOMPSON, Commissioner of Crown Lands.

3419

THE NEW ZEALAND GAZETTE.

NATIVE LAND COURT NOTICES.

Sitting of the Native Land Court at Ngaruawahia.

Registrar's Office, Auckland, 28th November, 1912. NOTICE is hereby given that a sitting of the Native Land Court will be held at Ngaruawahia, on the 14th day of January, 1913, to hear and determine the matters mentioned in the Schedule hereunder written, in respect of which applications have been received by the Registrar, and all such other matters as may be lawfully brought before it. {Auckland, 1913-3.} E. P. EARLE, Registrar.

SCHEDULE.

APPLICATIONS FOR PARTITIONS.

No.	Name	e of Applicant	i.			Name of Land.	
4	Hikihiki]Maketu (Earl and K	(ent)				Akau B 9.	
5	Hati Karaka		••	••	•••	, В 16в.	
6	Amiria Nutana		••			" D6.	
7	Matauwhati Tuhakaraina		••			Au-o-Waikato 2B 1.	
8	Tewenui Hoani	••	• •		••	", Maungatapu 3G.	
.9	Mere Rohe		••	••	••	Awaroa A 3.	-
10	Parewaikato Horomona (Ear		••	••	••	Hoeotainui North 6A 2.	
11 12	Hohua te Apa		•• .	••	••	Maketu.	
13	Taipua Kiwi Hori te Kanawa and others	••	••	••	••		•
14	Te Rauhinga Wiri		••	••	• • •	Mangaora 6.	
15	Mana Kaatinga and Maata H		••	••	••	. 6.	
16	Waretini Tukorehu		•••		•••	Marokopa 5B.	
17	Taupoki te Aho		••	••	• • •	Matamata North.	
18	W. G. Nicholls	••	••	••	••	,, 1.	
19	Tengore Kahu Tamihana		••	••	••	Mangakawa.	
20 21	Ngahoe		• •	••	••	Maungatautari 3A.	
21 22	Ani Waata		••	••	••	,, 3A .	
23	Ani Waata Ngaonepu Tairi		 	••	•••	,, 3 ∆. 3 ∆.	
24	Wiremu te Whitu and others		••	••		2. 5.	
25	Te Whakarua Matire		••			,, 3A 5A 4.	
26	Roka H. Hopere		••	• •		" 3A 5C.	
27	,			••		,, 3 ∆ 5C.	•
28	Pane te Ranga (Parr and Blo	,	••	••	••	,, <u>3A</u> 5C.	•
29	Hori te Ngoungou and others		••	••	••	,, 3A 5F.	
30 31	Wharepouri Whanatangi Karaba Naria Murina		••			,, За 5н	
32	Karaka Nepia Marino Pihana Karaka		••	••	••	,, <u>3A 5J.</u>	
33	Hira Waitoa		• •	••	••	,, 3A 5J. ., 3A 5J.	
34	Kare Ngahiwi (Earl and Ken		••		••	0. 7-	
35	Maaka P. Patene		••		••	,, 3A DJ. ,, 3A JJ.	
36	Taiki Heruika		• •		•	,, 3A 5J.	
37	Nukupera Ngahiki		••	••	•••	,, 3 A 5 J.	
38		••	••	••	•••]	,, 3A 5J.	
39	Ripeka Ngahiwi		••	••	••	,, За 5л.	
40 41	Wharepouri Whanatangi		••	••	••	., <u>3B</u> 2.	
42	Ngaonepu Petatana Karaka te Kaapo		••	••	••	,, 3c ,, 3c.	
43	Maaka P. Patene		••		••	2-4	
44	Tukere Rapata		•••		•••	,, 30 4A. ,, 30 4B.	
45	Tarika te Hura and others					,, 30 4B.	
46	Ani Waata					,, 3c 4b.	
47	Wetere te Paki		• •	••		" 3с 4в.	
48	Tewenui Hoani	••	••	•.•	••	,, 4B 7, Section 3.	
49	Wakena Tumuhuia		••	••	••	,, 4G.	
50 51	Moeakau Rangitarata		••	••	. • •	,, 4 H.	
51 52	Heta Reone Hamiora Riwai		••	••	••	,, 4H 7A. ,, 3A 1A.	
53	Hone Takawa	••	••	••		Onewhero 18g.	
54	Miriama Wetere	••				., 75.	
55	John William Coombe Madda	• •	••			Pac-o-Turawaru 2c 1.	
56	Tuatu Mita Mautara	••	••	••	••	Pakarikari 1B.	
57	Roka H. Hopere and Te Web	ni Ngahiriwa	۰.	· •	• •	Pepepe 105.	
58	Hoori Rina		••	• •	••	,, 167.	
59 60	Pareauake Wirihana	••	• •	••	••	,, 110. Pokuru 2₄ 2.	
60 61	Makawe Tapuwhenua Pare Tukere	•••	••	••	••	Puahue 2, Section 7c.	
62	James Finnerty (Earl and K	 ont)	••	••	••	Pukekura 177B and 176.	
63	Samos Finnerby (Barrand IX		••	••	••	,, 176 and 177A.	
64	Puru Rapata		••		•••	Tahuroa 1D.	
65	Tiahuia Reone		•• •			Tamahere 147.	
66	Wiremu te Whitu	••	••	••		Tauwhare 149.	
67	Wiremu te Whitu and Rangi	tionga Hore	a	••	• • •	,, 168.	
68	Kiri Matena Poki		••	••		Taupiri 194, 195, and 197.	
69	Te Muraahi Niketi	···		••	••	Tokanui 1B 2B.	
70	Ngawiki Rauroha or Parekan			••	••	", C 8B. Waina 62	
$\frac{71}{72}$	Maata Amuketi Te Rina Patene	••	••	••	••	Waipa 63. ., 63F.	
72	Te Rina Patene Ropiha te Kuta	••	••	••	••	,, 63F. ,, 82, Section 4.	
74 74	Wiri Taumaihi	••	••	••	•••	Waotu South C 6.	
75	Emere Pimihi			••	•••	Whangape 33.	
76	Awhitu Paroa		••	••		,, 72в.	
77	Tokotoko Tarao	••	••	••	••	• " 75.	
			••	••			

THE NEW ZEALAND GAZETTE.

78 Notice is hereby given that at this sitting of the Native Land Court the jurisdiction conferred on the said Court by an Order in Council dated the 30th of September, 1912, in respect of the block hereunder mentioned will be exercised. The said Order in Council was advertised in the New Zealand Gazette of the 3rd October, 1912. KUOITAHI NO. 2.

APPLICATIONS FOR SURVEY CHABGING ORDERS.									
No.	Name of Applica	nt.	Name of Land.	Date from which Interest is calculated.	Amount.				
					e _				
79	Chief Surveyor, Auckland		Hinuera lB 1		£ s. 21 1 21 1				
80			Maramarua 9B	4 17 hours and 1011	13 16				
			,, 9c	07 A	10 2				
81	** **	•• •	Maungatautari 1 South 1.,	27 August, 1912	12 9				
				1010	72 0				
			,, <u>3A 5A 2</u>		9 19				
	•		,, ЗА 5А 3		63 18				
			,, 3A 5A 4	1010	29 4				
		•	,, 3 A 5A 5		21 18				
			,, 3 A 5A 6		28 9				
			,, 3A 5A 7		125 10				
00			,, 3 A 5A 8		13 19				
82	,, ,,	••	{ ., 3A 5 B		12 1				
			" <u>34</u> 50		25 8				
			,, 3a 5d		60				
			,, За 5е		59 3				
			,, 3A 5F		51 0				
			,, 3 ≜ 5G		64 11				
			,, За 5н		37 4				
			(,, 3A 5J	8 " 1912	114 15				
83	Te Tawhi Tangia r iki		,, 5Аlв		7 18				
	_		Pakarikari la		11 15				
			,, 1в	12 ,, 1912	98				
			,, 2A	. 12 ,, 1912	65				
84			, 2в	10 1010	5 10				
04	Chief Surveyor, Auckland	••),, 2 c	12 ,, 1912	13 15				
			,, 3	10 1010	95				
			, 5	12 " 1912					
			(j, 6	10 1010	13 0				
			Pepepe 3A	10 M. 1010	8 17				
~~			, Зв	10 1010	6 14				
85	,, ,,	••	, 3c1	10 1010	3 8				
			" 3D	16 1019	65				
86			Pukekura 176, 177, 178	0 T 1010	ľ ľ				
	»» »»	•••••••••••••••••••••••••••••••••••••••	(Raoraokauere A	0 1010	34 2				
87	,, ,,	••	(P	0 1019	4 5				
			(Waina 69.	C Amount 1010	30 19				
			69m	e 1010	$ \frac{30}{21} \frac{19}{3} $				
			(9.	0 1010	$\frac{21}{28}$ $\frac{3}{11}$				
88,	,, ,,	••	69-	e " 1010	14 3				
	<i>2</i>		69.7	e 1010	39 18				
	<i>x</i>		69-	e	158 10				
89			17.1.1.1.001-	0 11 1 1010	$158 10 \\ 24 10$				
89 90	** **	••••••	1 117	0 Mar 1010	78 12				
	55 . 22	•• •	1 00.0	9 1019	-				
91	,, ,,	•• •	,, 00A 3	. Z ,, 1912	98 1				

	APPLICATION FOR INJUNCTION.									
No.	Name of Applicant.	Name of Land.	Nature of Application.							
92	Poui Pasta te Pohomahu	Opuatia 9c	Applying for an order restraining the Waskato River Board from removing stone from this block.							

Application to assess the Amount of Compensation payable to Owners of Native Land taken by Proclamation under the Public Works Act, 1908.

No.	Name of Applicant.	Nume of Land.	Area taken.	Purpose for which taken.
93	The Minister of Railways	Te Au-o-Waikato A	а. в. р. 14 1 10	Railway purposes.

AFPLICATIONS FOR EXCHANGES.

No	Name of Applicant.	Name of Land proposed to be exchanged.
94 95	Te Hui Poroaki Pepene Eketone Hauiti Tahatika, Kerengu Ngakete Toka Hotene	 Pukenui JB 1. Waipa 66A. Maungatapu B 2. "A.

REFERENCE BY THE CHIEF JUDGE TO THE NATIVE LAND COURT FOR INQUIRY AND REPORT.

No.	Name of Land.	Nature of Inquiry.
96	Maungatautari No. 34, Section 6	For inquiry and report as to the correctness of a certain name in the order for the land, and as to whether such name should be Hana Tutekoromahu or Kana Tutekoromahu.

APPLICATIONS UNDER SECTION 121 OF THE NATIVE LAND ACT, 1909.

No.	Name of Applicant.	Name of Land.	Nature of Application.
97 98 99 100	Teni Tuhakaraina	Te Au-o-Waikato No. 8 Te Akau D Nos. 15 and 16 Karioi Reserve (Te Whanga) Maungtautari Sa, Sec-	For cancellation of partitions.
101 102 103 104 105	Pure Tamebana and others Pohutuhutu Harare and others Moeroa Phillips (J. M. Melville) Nopera	tion 57 Onewhero, Lot 99 Hoeotainui North No. 68 Tauranga A Whangape, Lot 75 Lots 64 and 67	-

Application under Section 231 of the Native Land Act, 1908.

No.	Name of Applicant.	Name of Land.	Nature of Application.		
106	Napier and Smith (solicitors)	Rangitoto-Tuhua 61F No. 2	For consent to mortgage of the interest of Tawhairoa Taitoko (by his trustee, Taitoko Hiriako).		
	<u>.</u>	APPLICATIONS FOR PR	OBATE.		

No.		Nan	ne of Appli	cant.		•	Name of Land.	5.
107 108 109	Hori Erueti and Rewi Wetini Tame Pene	another 	 	••	••		Erueti Rapata. Ratana Hikaiaia. Te Ha Maetu.	· 1.

APPLICATION FOR LETTERS OF ADMINISTRATION.

No.			Name of Applic	ant.		Name of Deceased.	
110	Keebi te Rau	••	• •	••	•••	 Te Rau Kaimakariri.	

APPLICATION UNDER SECTION 178 OF THE NATIVE LAND ACT, 1909.

No.	Name of Applicant.		Name of Land.	Nature of Application.
111	Earl and Kent	••	Maungatautari 1A South 2	Applying that Motuiti Tuatini be declared an adult.

Applications under Section 184 of the Native Land Act, 1909.

No.	Name of Applicant.	Name of Land.	Nature of Application.	
112	Roka H. Hopere	Moerangi 1 and 3	For an order directing the Government Native Land Purchase Officer to pay the moneys held by him on behalf of Wharepouri Pita and other minors on account of the sale of the block to the	
119	J. Edwards	"	Land Purchase Officer to pay the moneys held by him on behalf of Paa Ritihia Erueti, Hiraka	
		an an Argenter An Argenter Argenter Ma	R. Erueti, Rai R. Erueti, and Hare M. Erueti on account of the sale of the block to Ritibia Erueti and James Edwards, the trustees of the said minors.	
114	Waikato Pita Mabu	••	For an order directing the Government Native Land Purchase Officer to pay the moneys held by him on behalf of Te Aomarama Waikato on account of the sale of the block to the trustee of the said minor.	

THE NEW ZEALAND GAZETTE.

E. P. EARLE, Registrar.

MATTERS ORDERED TO BE REHEARD UNDER SECTION 29 OF THE NATIVE LAND ACT, 1909.

No.	Ne	me of Land			Matters for Rehearing.		
115	Pepepe, Lot 20	••	••		Decision, Jated 19th July, 1912, partitioning the land.		
116	Te Akau, Waiuku V	Vest 143	••	•••	Decision, dated 29th July, 1912, appointing successors to Waakate Kui in these blocks, and granting letters of administration in the personal estate of the said Waaka te Koi.		
117	" "		••	••	Decision, dated 29th July, 1912, appointing successors to Waata te Koi in these blocks.		
118	Waiuku West 143	••	••	••	Decision, dated 29th July, 1912, appointing successors to Maramana te Koi in this block.		
119	, "	••	•••	••	Decision, dated 29th July, 1912, appointing successors to Mahera te Koi in this block.		
120	~	••	••	••	Decision, dated 29th July, 1912, appointing successors to Tai Ehu te Koi in this block.		
121	Opuatia 5B 2C, Op Opuatia 6C 2, Kai				Decision, dated 22nd July, 1912, appointing successors to Heni Hara Kukutai in these blocks, and granting probate of the will of the said Heni Hura Kuhutai.		

Sitting of the Native Land Court at Whangarei.

Registrar's Office, Auckland, 27th November, 1912. NOTICE is hereby given that a sitting of the Native Land Court will be held at Whangarei on the 14th day of January, 1913, to hear and determine the matters mentioned in the Schedule hereunder written, in respect of which applications have been received by the Registrar, and all such other matters as may be lawfully brought before it.

[Auckland, 1913-2.]

SCHEDULE. Applications for Partitions.

No.	N	ame of Appli	cant.			Name of Land.
19	Te Arani Kimete and Rail	ha Kimete			• •	Horahora 1A 4.
20	Pereri Kerepeti					" 1B 4.
21	Puhi Tia					Kaikou 1B.
22	Rehe Matini and Mihi Re	he	• •			" 2c.
23	Marara Eparaima	••	••			. C.
24	Wataotehauwere					Mangapaepaina 2.
25	Reweti Pitimana					Mangawhati 1.
26	Marara Eparaima					Maromaku A.
27	Hoera (Haimona) Marupo	and Ruhaii	na Haimona			Marumaru A 2.
28	Keha Wikamo		••			Mimitu and Ruarei.
29	Ngahinu Netana					Oriwa.
30	Rihi Keepa					Otaika 4c.
31	Ngaroma Arena					Parahaki 1.
32	Arona te Ru	••				" 1.
33	Mate Komene					"
34	Keha Wikamo	••				<i>"</i> 7.
35	Hone Paama	••			· •	Parangarahu.
36	Katerina Mahuta	••	••			Pehiawere.
37	Rihi M. Kake and Henare	e Kake				W
38	H. Nehua					Puhipuhi 5.
39	Keti Hohaia	••		••		Pukanakaha.
40	Eruera Mahanga		• •			Pukepoto C 5B 1.
41	Haroka Iwi Rutene					Ruapekapeka 1H 2.
42	Henare Wata	••		••		Ruatahi 2c.
43	Eruera Mahanga	••				Taiharuru 2.
44	Kete Hohaia	••	••			Tuateanui.
4ô	Hirini Paraone	••	• •			Waipapa.
46	Patira Whenu	••	• •			Whakapae 2B North.
47	Reinana Netana 🛛	••	• •	· •	• • •	Whatitire 1F 3.
48	Tirarau Renata and Marae	ea Renata				" 131 Зв 2.
49	Koke Wiremu	••	• •			" 13 1 3.
50	Reti Haimona	••				" 13к.
51	Tari Norris or Tari Panohe	o	••		••• }	" 13z 9в.

APPLICATIONS FOR EXCHANGES.								
No	Name of	Applie	eant.		Name of Land proposed to be exchanged.			
52 53 54 55	(Tame Haimona Reti Haimona Hori Tarawau Haimon Tame Haimona (Henare Werengitana Whare Kimete (Wati Tito Poutu Kiore	 na 	··· ··· ··· ···	•••	Whatitiri 13k. Te Hihi. 388 Section 10, Block XIV, Purua Survey District. Te Hihi. Rehuatane. Horahora 1A. Whavitiri 13 No. 3. Mareikura G 2.			

3424

THE NEW ZEALAND GAZETTE.

No. 88

Applications for Survey Charging Orders and for Defined Portions of Land in Liquidation of Survey Frees.

No.	Name of Applicant.	Name of Applicant. Name of Land.			
56 57 58 59 60 61 62 63 64 65 66 67 68 67 71 72 78 74 75 76 77	Chief Surveyor, Auckland		Haawhe Maruata 2 Oriwa 1A 1B 1C 1C 2 3A 3B 1 3B 2 Piritaha 2B 2C Puhipuhi 4B South 1 4B 2 Takabiwai Whatitiri 13z 5 13z 9B 1 13z 9B 3 13z 9B 5 13z 9C 2 13z 9C	5 September, 1911 7 December, 1910 22 January, 1912 18 January, 1912 14 October, 1910 4 April, 1910 16 October, 1912 	$\begin{array}{c} \pounds & s. & d. \\ 2 & 10 & 0 \\ 9 & 14 & 6 \\ 10 & 3 & 2 \\ 14 & 6 & 1 \\ 14 & 7 & 7 \\ 5 & 12 & 3 \\ 17 & 4 & 7 \\ 5 & 18 & 7 \\ 8 & 1 & 7 \\ 17 & 11 & 2 \\ 40 & 14 & 0 \\ 24 & 3 & 9 \\ 22 & 7 & 6 \\ 72 & 16 & 0 \\ 22 & 19 & 6 \\ 47 & 15 & 11 \\ 3 & 0 & 8 \\ 2 & 7 & 5 \\ 8 & 6 & 1 \\ 8 & 14 & 9 \\ 17 & 10 & 4 \\ 6 & 16 & 0 \end{array}$

MATTER REFERRED TO THE NATIVE LAND COURT UNDER SECTIONS 120 AND 121 OF THE NATIVE LAND ACT, 1909.

No.	an a	њ. ¹	Name of Land,		Nature of Matter for Inquiry.	
78	Takahiwai	••		••••••	For amendment of the partition orders so that the road through the block may be declared to be 1 chain in width, and after wards proclaimed a legal road by the Crown.	

79 Notice is hereby given that at this sitting of the Native Land Court the jurisdiction conferred on the said Court by an Order in Council dated the 9th of February, 1912, in respect of the block hereunder mentioned will be exercised. The said Order in Council was advertised in the New Zealand Gazette of the 22nd February, 1912. MAUNU No. 2.

	Application under Section 29 of the Native Land Act, 1909.										
No.	Name of Applicant.	Name of Land.	Nature of Application.								
80	Katerina Kake	. Pukepoto C 5E .	Applying for an order directing the Public Trustee to pay over money due on account of lease.								

APPLICATIONS FOR LETTERS OF ADMINISTRATION IN PERSONAL ESTATES.

No.		Name of Applica	enti -			Name of Deceased.
	Thomas H. Wellington	••	••	••	••	Taupiri Mihaka.
82 83	Heni Kingi	••	•••	••	••	Mihiterina Kereopa. Pera te Taka.

Sitting of the Native Land Court at Invercargill.

Registrar's Office, Wellington, 4th December, 1912. N OTICE is hereby given that a sitting of the Native Land Court will be held at Invercargill on the 18th day of December, 1912, to hear and determine the matters mentioned in the Schedule hereunder written, in respect of which applications have been received by the Registrar, and all such other matters as may be lawfully brought before it.

[Wellington, 1912-59

SCHEDULE.

E. A. WELCH, Registrat.

APPLICATION FOR CONFIRMATION OF ALIENATION.

Nc	Nature of Alienation.	.	Date.	Name of Land.	Names of Parties.				
83	Mortgage	••	14 September, 1912	Waikouaiti, Block 12, Section 51	Hoani Matiu to Dalgety and Co. (Limited).				

THE NEW ZEALAND GAZETTE.

APPLICATIONS	FOR	PARTITIONS.	

No.		Nam	ie of Applicar	Nan	e of Land					
84	Caroline Peters		••	••	••	 Jacob's River Hundr	ed, Block	: 25,	Section	13.
85	"	••	••		••		"	25,		51.
86	#	••		••		 ,,	. #	25,	"	74.
87	Hoani Matiu and	Tare Tani	era Matiu	• •		 Omaui Native Reser	ve.			
88	Caroline Peters	••		• •		 Oue, Section 184, Bl	ock 7.			
88a	Tini Reko Driver	and others	3			 Mataura No. 3.				

APPLICATION FOR SURVEY CHARGING ORDER.

No.	Name of Applicant.	Name of Land.	Amount.
92	The Chief Surveyor, Invercargill	Jacob's River Hundred, Block 25, Sections 1 and 2, Subdivisions 1, 2, and 50 " 16, 36, and 44 " 17, 35, and 38 " 3, 14, and 49 " 15, 57, and 43 " 11, 12, 13, 20, 21, 22, 30, 31, 32, 39, 40, 41, 42, 51, and 52 " 4, 18, 19, 33, 34, and 45 " 5, 6, 7, 8, 9, 10, 45, 46, and 47	£ s. d. 2 9 4 2 9 4 2 9 4 2 9 4 2 9 4 2 9 4 2 9 4 12 6 8 4 18 8 7 8 0

Sitting of the Native Land Court at Taihape.

Registrar's Office, Wanganui, 29th November, 1912. N OTICE is hereby given that the matters mentioned in the Schedule hereunder written will be heard by the Native Land Court sitting at Taihape on the 8th day of January, 1913, or as soon thereafter as the business of the Court will allow. [Wanganui, 1912-24.]

SCHEDULE.

APPLICATIONS FOR PARTITION.

,. 	APPLICATIONS FOR PARTITION.										
No.	Nan	ne of App	licant.			Name of Land.					
3	Kewa Pine and Henare Tee	hi .				Awama 97 Nr. 11					
4	Kerei Hokowhitu	, in		••	• •	Awarua 20 No. 11.					
5	Pikerangi Wereta				••	" 3D 3 No. 12.					
6	Patate Wharepapa	•••		••	••	,, 4A 3E No. 4A 2. ,, 3A No. 2K.					
7	Naganini Din .			••	•••						
8	Kerei te Hokowhitu			••	••	,, 20 135 No. 7					
9	Te Aoterangi Mare			••	••						
10	Rongonui te Whitu				••	,, 2B 3D. Ngapakihi No. 1.					
11	Parekura Hakopa										
12	Hiraka te Rango				••	, No. 2F. Mangaohane IA.					
13		••		••	••	3					
14	, ,,, , , , , , , , , , , , , , , , ,	•••		••	••	" lc.					
15	»» ··	••	••	••	••	Oruamatua 1x No. 2.					
16	>> · · >> · ·	••	••	••	••	" No. 1s.					
17	39 · · · 39 · · ·	••	••	••	••	,, 1 B No. 2.					
18	Reupena Mete Kingi, for a	 mlionnta	••	••	••	" 1x No. 1.					
19	H. M. Downs, for Kehu Ng	phicants	Dominia	• •	••	Oruamatua Kaimanawa 2B 2.					
20	Perata Maikuku			••	••)	Pouwhakarua No. 1B.					
$\overline{21}$	Pihopa Turehu	••	••	• •	••	Raetihi 2B No. 3c.					
$\frac{1}{22}$	Te Makatea Makatea	••	••	••	••	,, 2B No. 2B.					
23	Te Peehi te Opetini	••	••	••	••	,, <u>2B</u> 2C.					
24	Ripeka te Peehi	••	••	••	••	" 2B 3A .					
25	Te Herewini Tupaka	••	••	••	••	,, 2в 3с.					
26	Ata Tamehana Kupa and I	· · ·	••	••		" 2в 2с 1.					
$\frac{20}{27}$	Mataera Rongonui			••	••	,, 2B 2C 2A.					
$\frac{1}{28}$	e	••	••	••	••	,, 2в No. 2с.					
29	Richmond Davies, for Wini		••	••	••	" 2B 2C 1.					
30	Te Makatea te Oro		••	••	••	Rangipo Waiu B No. 5.					
31	Ropoama Pohe	••	••	••	••	Raetihi 2B 2B No. 3c.					
32	Te Peehi te Opetini	••	••	••	••	Raketapauma 2B 1.					
33.	Pihopa Turehu	••	••	••	••	Tataramoa B.					
34	Te Peehi te Opetini	••	••	••	••]	Urewera 2A No. 2.					
35	TY1 TT1 1 1	••	••	••	••	,, 2A No. 2.					
36	Te Pechi te Opetini	••	••	••	••	Waimarino A 21.					
37	Ngamimi te Mangumangu	••	•- •	• •	••	" A 13.					
38	Te Oro Kairakau	••	• •	••	•••	,, 3l.					
39	Ngamimi to Manager	••	••	••	••	,, 3n.					
39 40	Ngamimi te Mangumangu Te Waonui-a-Tane	••	••	••		" 3L.					
40	TT TT	••	••	••	••	,, Зл.					
42	Te Peehi te Opetini	•• '	••	••	•• 1	,, 3н.					
43	-	••	••	• •	••]	,, Зм.					
43 44	Te Herewini Tupaka (Tawh	••	••	••		" A 13					
44 45	Ngamimi Mananana		••	••	••	" No. 3F.					
40	Ngamimi Mangumangu	••	••	••	••	", No. 4.					
40 47	Te Oro Kairakau	••	••		•••	Waimarino.					
47 48	Heremaia Tamaahu	••	••	••		" A 13g.					
48	Pihopa Turehu	••	••	••		" No. 3н.					

DEC. 5.]

3426

THE NEW ZEALAND GAZETTE.

[No. 88

APPLICATIONS UNDER PART VI OF THE NATIVE LAND ACT, 1909, FOR EXCHANGES.

No.	Ne	me of A	pplicant.			Name of Land.	:
49 50	(Taurerewa Tawharetoa (Mihi Ngaraho Rangiapoa Waikari Paora Rihiona	••	•••	•••	 ••	Waimarino No. 3. Taumatamahoe 2B 2B. Awarua 2C, 13B, and 13Q. Raketapauma 1T No. 2.	

APPLICATIONS FOR APPOINTMENT OF NEW TRUSTEES FOR MINORS.

No.	Name of App	licant.			Name of Land. Name of Minor.
51 52	Raupi Tanguru Ngarimu te Roringa	••	••		Waimaring No. 4. 9. The Kurukaange te Bare Bataka
53	Rangiwhakahana Hireti	••		••	America Ac 10, Sub 0 Hiromone Temehane and Rine
54	. #	••	••	••	" 1A No. 2 West H Hiromena Tamehana and Rina Tamehana

Application to succeed to Personalty.

No.	Name of Applicant.	Name of Deceased Person.	Personalty.		
55	Morehu Taone	Harawira Heperi	Money.		

	APPLICATION UNDER SECTION 425 OF THE NATIVE LAND ACT, 1909.								
No.	Name of Applicant.	Name of Land.	Nature of Application.						
56	Arrowsmith and Loughnan	Section 3 of Lot 114, part Reserve 1644, Block XIV, Waitaki Survey District	Applying to the Court to recommend His Excellency the Governer to consent to an alienation of the said land.						

APPLICATIONS FOR INJUNCTIONS.

No.	Name of Applicant.	Name of Land.	Nature of Application.			
57 58	A. T. T. Cooper Te Herewini Tupaka or Te Here- wini te Tawhero		Applying to the Court for an injunction prohibiting T. A. Harris from cutting and removing timber from and constructing a tram-line over the land until the partition and survey are completed. Applying to the Court for an injunction prohibiting T. A. Harris from cutting and removing the timber from the land until the partition is com- pleted and registered.			

APPLICATION UNDER SECTION 91 OF THE PUBLIC WORKS ACT, 1908.

No.	Nan e of Applicant.			Name of Land.		Nature of Application.				
	Henare Teehi	••	••	Awarua 4c No. 5	••	Applying for an assessment of compensation for lands taken for railway purposes, and an inquiry as to what persons are entitled to such compen- sation.				

APPLICATIONS UNDER SECTION 34 OF THE MAORI LANDS ADMINISTRATION ACT, 1903, TO CUT OFF PORTIONS OF LAND TO SATISFY UNPAID SURVEY LIENS.

No.	Name of Applicant.			Name of La		Amount.		
60 61 62 63 64 65 66 67	The Commissioner of Crown Lands	··· ·· ·· ·· ··	· · · · · · · · · · ·	Awarua 3B 2J No. 3 " 3D 3 No. 16 " 3D 3 No. 17C No. 1 " 2C No. 12D Motukawa No. 1B " 2F No. 2 " 2E No. 2 Rangipo Waiu No. 1B	· · · · · · · · · · ·	··· ·· ·· ·· ··	••• ••• ••• ••• ••• ••• •••	\pounds s. d. 5 10 3 9 8 1 11 0 11 1 1 5 29 18 8 25 19 1 9 8 9 95 16 8

THE NEW ZEALAND GAZETTE.

Sitting of the Native Land Court at Kaiapoi.

Registrar's Office, Wellington, 3rd December, 1912. N OTICE is hereby given that a sitting of the Native Land Court will be held at Kaiapoi on the 8th day of January, 1913, to hear and determine the matters mentioned in the Schedule hereunder written, in respect of which applications have been received by the Registrar, and all such other matters as may be lawfully brought before it. [Wellington 1912-58.]

APPLICATIONS FOR CONFIRMATION OF ALIENATIONS.

No	Nature of	Alienation.		Date.	Name of Land.	Names of Parties.
1	Conveyance		11	May, 1910	Arowhenua 881, Town Section 18	Kiti Kihau to Rahera Whitau.
$\frac{2}{3}$	Sale ,,		16 13	January, 1911 February, 1911	Kaiapoi, Section 111 ,, ,, 130	Hana Pohio and others to J. B. Moody. Teone Maka Mokomoko to Robert McQuillan.
4 5 6	Conveyance Lease		$ \begin{array}{c ccccccccccccccccccccccccccccccccccc$, 1911 April, 1911 December, 1910	$ \begin{array}{cccccccccccccccccccccccccccccccccccc$	Ditto. Rakapa Pohio to Hana Pohio Rickus. Hoani Matiu and others to William
7	,,			May, 1911	" 163	Morris. Rewi Kirini and others to Robert McQuillan.
8 9	Conveyance		$ \begin{array}{ccc} & 22 \\ & 31 \end{array} $	March, 1911 ,, 1911	,, ,, 113 ,, ,, 89	Teone Pohio to J. B. Moody. James Rickus and another to J. Judson.
$10 \\ 11 \\ 12$	Sale Lease Sale		$\begin{array}{c c} & 31 \\ & 7 \end{array}$	September, 1911 July, 1911 October, 1911	$ \begin{array}{cccccccccccccccccccccccccccccccccccc$	Bachel Manning to J. Judson. Marakaia Uru to J. Judson. Hohepa Teihoka to J. Judson.
13 14	Conveyance Sale		22	September, 1911 October, 1911	,, ,, 35 ,, ,, 125	Teone Maka Mokomoko to H. W. Uru. Roka Tarakou and others to Robert McQuillan.
$15\\16$	"		26 7	" 1911 November, 1911	", ", 245 Arowhenua 881, Sec- tion 9A	Wi Riwai and others to R. J. Taylor. Horomona Matiu Tuhoro to Wiremu Torepe.
17 18	Lease		3	,,	Kaiapoi, Section 103	Hilda Barrett and others to E. C. Pateman.
19	" "			November, 1911 .	,, ,, 7	Ruapapera te Uki and others to Robert McQuillan. Teo Tipa and others to G. T. Herridge.
20 24	Sale Lease			April, 1912	,, ,, 110 ,, ,, 78	Pirihira Ngamiro to Whakarau te Kotua. Wiremu Koti to W. F. Rehu.
22 23	,,			July, 1912 February, 1912	", ", 34 Waipuna, Sec-	Haimona Harawira and others to William Crane.
	**	•••			tions 25634 and 25635	Hone Tare Tikao and others to Mabel Jane Coop.
$\frac{24}{25}$,,		. 14	,, 1912	Waipuna, Sec- tion 25633 Waituera	Barney McKenzie and others to Mabel Jane Coop. Teone Maka Mokomoko and others to
26	,,		•	•••	Kaiapoi, Section 6	J. M. Young. Te Hau Korako and others to R. J.
27	,, 			August, 1912	Wairewa 887, Block 3, Section 8B	Borland. Hohepa te Paro and others to H. T. Karetai and another.
$\frac{28}{29}$	Sale Lease			September, 1912	Wairewa 887, Block 4, Section 7	Rawiri Ropata to S. T. Harris.
40	110096	•••••••••••••••••••••••••••••••••••••••	. 14	February, 1908	Kaiapoi, Section 78	Henare te Kota to J. B. Moody.

APPLICATIONS FOR PARTITION.

No.	Name of Applicant.		Name of Land.		
32 33 34 35 36 37 38 39 40 41 42 43	Ani Aldridge, by her solicitors, O. and R. Beere Ruapapera te Uki and others, by their agent, H. Jean Duthie Martin	 Iliams 	· · · · · · · · ·	139B. Onuku 886, Section 3	

APPLICATIONS	FOR	EXCHANGE	OF	LAND.
--------------	-----	----------	----	-------

No.	Name of Applicant.				Name of Land.		
94 95 96 97	{Henare Whakatau Uru Hone Wetere Reiroa William Daniel Barrett Ibaia Weepu William Daniel Barrett Ihaia Weepu Hamuera Reupene Wi Orurea Uru	· · · · · · · · ·	··· ··· ··· ···	··· ··· ··· ··	· · · · · · · · · · ·	Tawhitioterangiwetea. Port Levy 874, Section 3. Wairewa 887, Block 4, Section 20. Kaiapoi, Section 34. " 45. " 90B. " 128. " 140.	

3427

MAORI LAND ADMINISTRATION NOTICES.

Sitting of the Waiariki District Maori Land Board at Rotorua.

Waiariki Maori Land Board Office, Rotorua, 27th November, 1912. N OTICE is hereby given that a sitting of the Waiariki District Maori Land Board will be held at Rotorua on the 17th day of December, 1912, at 10.30 o'clock in the forencon, to hear and determine the matters mentioned in the Schedule hereunder written, in respect of which applications have been received by me, and all such other matters as may be lawfully brought before it. JAS. W. BROWNE, President.

SCHEDULE.

APPLICATIONS FOR CONFIRMATION OF ALIENATIONS UNDER SECTION 218 OF THE NATIVE LAND ACT, 1909.

No.	Record No.	Nature of Alienation.	Date.	Name of Land.	Names of Parties.
		<u></u> _	ADJOURNED A	PPLICATIONS.	₩ <u></u> ₩ <u>₩</u> ₩ <u>₩</u>
1	1912/88	Transfer	26 February, 1912	Parish of Rangitaiki, Lot 7	Hurinui Apanui and others to
2	1 912 /89	"	26 " 1912	Parish of Rangitaiki, Lot 8	Thomas Davies. Emere Apanui and others to Thomas Davies.
3	1912/99	"	16 April, 1912	Pukehina D	Te Porarere Kanu to S. H. Mc Dougall.
4 5	1912/101 1912/105	,, ,,	16 ,, 1912 5 March, 1912	" D Whangaparaoa No. 2P	Ditto. Paratene Kamura and another to J. J. Spratt.
6	1912/114	Lease	3 May, 1912	Waimana, Lot 266B No. 4	Hoani Poururu and others to E. J. Ewers.
7.	1912/115	,,	3 " 1912	" Lot 266B No. 3	Evers. Retimana Hemara and others to E. J. Ewers.
8	1912/119	Transfer	••	Rangitaiki 14, Section 5	Hunia Tarewa and others to Mary Reid.
9	1912/131	Lease	••	Tarewa No. 10	Ekana Tiaki and others to J. H. Taylor.
10	1912/132	Transfer	••	Owhatiura South No. 4, Section 2B	Te Wiremu Matene and others to J. H. Taylor.
11	1912/81	» ,		Pukehina D	Miriana Koraki and others to D. Grant.
12	1912/216	,,	22 July, 1912	Kaitao-Rotohokahoka No. 1¤	Kepa Ehau and others to George French and Patrick Joseph MacLoughlin.
13	1912/217	,, ···	6 September, 1912	Lot 119, Town of Rich- mond	Tango Kokiri to Harry Roberts Burt.
14	1912/233	Lease	13 July, 1912	Lot 60A No. 2A, Parish of Rangitaiki	Makuini Te Tau and others to Tame Ngaheu.
15	1912/237	Transfer	7 June, 1912	Town of Richmond, Lot 100	Te Hoepo Ngarepo and Huka Nga- repo to Harry William Burt.
16	1912/239	,,	••	Rangatira No. 5	Kahui te Kerehi to Thamas Bal- four Noble.
17	1912/266	,,	1 October, 1912	Karangi A No. 2	W. K. Wihapi to Samuel James Conn.
			NEW APPLI	CATIONS.	
18	1912/269	Transfer	5 August, 1912	Waotu South No. 12	Poria Kararaina and others to Frederick Charles Barnett (Parr
19	1912/270	9 9 ••	24 ,, 1912	Huihuitaha No. 2н No. 2	and Blomfield). Te Raiti te Hewi and others to Frederick Charles Barnett (Parr
20	1912/271	3 9 • •	4 October, 1912	Whakapoungakau No. 16 No. 1A	and Blomfield). Rapata Kereama te Kiri to Wil- liam Henry Smith (Rhodes and
21	1912/274	,,	29 September, 1912	Section 1, Block XVI, Rotorua Survey District (part)	Hampson). Henare Werahiko and Turi te Atuahaerangi to Joseph Ever- ard Martin and Herbert Munro
22	1912/296	Lease	30 " 1911	Section 1, Block VII, and Section 1, Block IV (part), Waihi South	Martin (Rhodes and Hampson). Parehamoa Taraipine and Te Aopango Taraipine to Thomas Hannon (Rhodes, Hampson,
23	1912/297	Sale	22 April, 1912	Survey District Rotoiti No. 4 (part)	and Buddle). Te Marearea and Te Kaiaotea to William Boyle Bennett and George Urquhart (George Urqu-
24	1912/302	Transfer	13 May, 1912, and 22 June, 1912	Ngatipahiko B No. 3c No. 7	hart). Heketua Pikoko and Keita Pikoko to Henry Albert Alexander (Hill and Fleming).
25	1912/30 3	Sale	22 May, 1912, and 18 October, 1912	Parawai No. 1H	Emere Rangiwhakatakohe and others to William Rogers.
26	1912/313	Transfer	24 September, 1912	Ngatipahiko B No. 3c No. 3	Hoani Takitahi and others to James McCracken (W. A. Car-
27	1912/317	Lease	30 " 1912	Waione No. 3B	ter). The Committee of Incorporated owners to Hester Walker (John

THE NEW ZEALAND GAZETTE

.

3429

APPLICATIONS FOR CONFIRMATION OF ALIENATIONS UNDER SECTION 218 OF THE NATIVE LAND ACT, 1909 - continued.

No.	Record No.	Nature of Alienation	a.	Date.	Name of Land.	Names of Parties.
				NEW APPLICATI	ons—continued.	
28	1912/324	Mortgage		27 May, 1912	Karaka	John Dods and Harawira Augus to the Bank of New Zealand (Kirk and Neumegen).
29	1912/326	,,	••	27 ,, 1912	,,	Susan Dods to the Bank of Nev Zealand (Kirk and Neumegen).
30	1912/332	Transfer		18 November, 1912	Whakapoungakau No. 16 No. 1B No. 2	Makereta Atutahi to William Henry Smith (Rhodes and Hampson).
31	1912/334	Sale	•••	18 " 1912	Kaitao Rotohokahoka 3A No. 3	Wharawhara Tautari to Henry
32	1912/335	,,		12 August, 1912	Rotomahana Parekarangi 3A 3B 5C 2	Pulham Ford (G. Urquhart). Pini Ru Kingi and others to Richard Handcock (George Urquhart).
33	1912/336	,.		12 ,, 1912	Rotomahana Parekarangi 34 3B 5c 1	Henare Ariariterangi Taiporutu to Richard Handcock (George Urquhart).
34	1912/341	,.		18 November, 1912	Kaitao Rotohokahoka No. 3B No. 1	Wiremu Ranapiri to Thomas Wil
35	1912/342	,,,,,,,,,,,,,,,,,,,,,,,,,,,,,,,,,,,,,,,		22 ,, 1912	Waikuta No. 1 A No. 1	liam Hughes (George Urquhart) Waireti te Aohinga and Rihi Tae- kata to Thomas Boyd (George Urquhart).
36	1912/343	,,,		19 " 1912	" No. 14 No. 2	Karo Hori and others to Thomas
37	1912/344	>>		22 ,, 1912	,, No. 14 No. 8	Boyd (George Urquhart). Pararangi Akuhata and others to Thomas Boyd (George Urqu- hart).
38	1912/345	,,,,,,,,,,,,,,,,,,,,,,,,,,,,,,,,,,,,,,,		1 " 1912	" No. 1A No. 7	Hiahianui Renati and others to Thomas Boyd (George Urqu- hart).
39	1912/347	.,	••	23 " 1912	Te Puke No. 20 No. 3	Hipera Rauru to Jane Elizabeth Lemon (O. J. Hodge).
10	1912/348	>7	•••	23 November, 1912, and 26 November, 1912	Ohinewaiura No. 8	Ratema Wharerangi and others to Jacob Barnett Kravis (Rhodes and Hampson).
1	1912/349	Lease	•••	4 November, 1912	Rotoiti No. 4 (part)	The Proprietors to Mita Makiha and Kerei Hori Taiawhio (W. A. Carter).
2	1912/350	Transfer	•••	10 October, 1912	Waiatuhi	Emare Wikiriwhi and Mereana Wikiriwhi to James George Dalbeth (W. A. Carter).
-3 -4	1912/351 1912/352		•••	23 November, 1912	Kawaha No. 51	Te Arawhato Taro to Frederick Augustus Bennett (W. A. Carter).
5	1912/353		•••		Miringa No. 2c Lot 30c No. 6, Parish of	Hamiora te Mateiwa to Frederick Augustus Bennett (W. A. Carter).
6	1912/354				Rangitaiki	Herewini Waata to William Phil- lips (W. A. Carter).
7	1912/355			12 October, 1912	Tahora No. 2A E 1, Sec- tion 2	Paruru Tamaikoha and others to Frederick Ansel Tiffen (George Urquhart).
8	1912/356			23 August, 1912	Waiteti No. 2, Section 1B No. 4 Okere No. 1 and Kaitao	Maria Ngamotu and others to David Lundon (George Urqu- hart).
9	1912/357	". Deed of settl		1010	Rotohokahoka 3c 4	Morehu Raina to John Herbert Hankins (George Urquhart).
	•	ment		12 ,, 1912	Okere No. 1 and Kaitao Rotohokahoka 3c 4	Ditto.
0	1912/358	Transfer .	·	2 November, 1912	Miringa No. 2B	Eruera te Wharehoro to William Rogers.
1 2	1912/359	a 1		16 October, 1912	Section 129, Parish of Matata	Te Whai Warbrick and another to David Harold Potter (R. M. Tolhurst).
3	1912/360 1912/361	The second second		20 August, 1912	Lot 209, Parish of Te Puna	Hori Paki and others to Herbert Pasquall Clarke (George Urqu- hart).
	1912/362		•		Kawaha No. 5N No. 3C Waikuta No. 1A No. 4	Te Wiremu Matene and Wirimena te Rangikino to Meri Meremena (George Urquhart). Nataria Rotohiko to Thomas
	1912/363		•			Boyd (George Urquhart).
	1912/364	a. I.	•	• •	Tuporo No. 18 No. 5 (part)	Waireti te Aohinga to Margaret Jean Clarke (George Urquhart).
				••	Rangitaiki. Lot 1A No. 1	Ema Himone and others to Mary Reid (Rhodes and Hampson).
	1912/365	,. .	•	••	,. Lot 1A No. 2	Hoha Hemara and others to Mary Reid (Rhodes and Hampson).
.	1912/366 1912/367	,, .		• • •	"Lot IA No. 3	Aukaha Pene Rangitikei and others to Mary Reid (Rhodes and Hampson).
A	1912/367	••		9 November 1019	,, Lot IA No. 5	Erueti Matutaera and others to Mary Reid (Rhodes and Hamp- son).
A.'	714/009	,, .	. 2	9 November, 1912	Waiwherowhero No. 1	Amohia Kingi te Aurei Rotohiko to Edward La Trobe Hill (George Urquhart).

THE NEW ZEALAND GAZETTE.

Applications for Precedent Consent to Alienations under Section 209 of the Native Land Act, 1909.

No.	Record No.	Natur of Alienati	-	Name of Land	Names of Parties.
•		······································	· .	ADJOURNED APPLICATIONS.	
60	1912/121	Transfer		Kawaha No. 5E	Aokorewarangi Ieni and others to Robert King.
61	1912/241	Lease	·	Waotu North No. 1c No. 2	Natives to Sydney Percival Crawford.
62	1912/242		·	No. 2A, Section 3	
63	1912/243			" No. 2A, Section 4	
64	1912/244			"No. 3c, Section 2	
65	1912/245			" No. 3D, Section 2	
66	1912/246			Waotu South No. 5	Natives to Thomas Henry Crawford.
67	1912/247			No. 6	
68	1912/248			No. 7	
69	1912/249			No. 8	<i>"</i>
70	1912/250			No. 9	<i>"</i>
71	1912/252			No. 10	. Natives to Cecil Walter Adams.
72	1912/255			No. 14	
78	1912/257		••	" No. 15	
74	1912/259	• ••	••	"No. 16	. Natives to Sam Herbert Harrison.
75	1912/261	• ••	••	Waotu North 2J, Section 3	
76	1912/261		•••	25, Section 4	•• • •

Applications to recommend His Excellency the Governor to Consent to Mortgages under Section 230 of the Native Land Act, 1909.

No.	Record No.	Nature of Alienation.	Date.		Na	me of Land.		Names of Parties.
			N	EW APP	LICATIONS.			
77	1912/323	••	27 May, 1912	••	Karaka	•••	••	John Dodo and Harawira August and the Bank of New Zealand
78	1912/325	••	27 " 1912	••	~	•	••	(Kirk and Neumegeu). Susan Dods and the Bank of New Zealand (Kirk and Neumegen).

Application under Section 296 of the Native Land Act, 1909, to recommend His Excellency the Governor to revoke the Order in Council vesting Land in the Waiabiki District Maori Land Board.

No.	Record No.	Name of Land.	Names of Parties
79	1912/368	NEW APPLICATION. Whakapoungakau No. 16	Raimapaha Matene and others (Rhodes and Hamp- son).

Applications to recommend the Hon. The Native Minister to Consent to Alienations under Section 298 of The Native Land Act, 1909.

No.	Record No.	Nature of Alienation.	Name of Land.	Names of Parties.
80 81	1912/322 1912/333	Sale Lease	NEW APPLICATIONS. Otawa a Waitaha 1B Section 3 Matata, Lot 72B No. 3G	Wiremu Ngatote and others to Gilbert William Brown (J. A. Hawkins). Huhana te Herewaka to Albert John Rhodes (Rhodes and Hampson).

Meeting of the Aotea District Maori Land Board.

Wanganui, 30th November, 1912. N OTICE is hereby given that a sitting of the Aotea District Maori Land Board will be held at Wanganui on Monday, the 16th day of December, 1912, at 10.30 o'clock in the forenoon, for the purpose of considering the matters mentioned in the Schedule hereunder written, and such other matters as may be lawfully brought before it. It is hereby notified, for the general information of parties, that, unless reason is shown to the contrary, the Board will dismiss, on the ground of non-prosecution, any of the applications hereinafter referred to as "Adjourned Applications' which are not brought on for consideration at the meeting.

Dec. 5.]

THE NEW ZEALAND GAZETTE.

SCHEDULE.

APPLICATIONS FOR CONFIRMATION OF ALIENATIONS.

No.	Record No.	Nature of Alienation.	Date.	Name of Land.	Names of Parties.
	<u> </u>		ADJOURNED A	PPLICATIONS.	
1	10/81	Lease	•• (Rakautaua 3	Ruahoata te Ihioterangi to James Dempsey (Armstrong and Craig).
$\frac{2}{3}$	$rac{10/83}{10/172}$,, ,,	11 July, 1910	,, 3с ,, 3в	Ditto. Aporo Karaka to James Dempsey (Armstrong and Craig).
4	11/13	,,	•	Motukawa 2b 16b No. 2	Te Hira Ngapaki and others to
5	11/14	,,		" Nos. 8 and 12	John Chase. Heni te Whakaheke to Hector E.
6	11/95	"•	16 February, 1911	Murimotu 5B 4A	Gardiner (J. M. Fraser). Mata Ihaka to L. Strachan
7	11/114	,,		Raetihi 2B 2B	(G. Hutchison, Esq.). Hoani Turehu and others to Arthur
8	11/139	Sale	30 May, 1911	Oakura Town Belt, Sec- tion 5	B. Harris (T. A. Harris). Hikanui Taiwhiri and others to M. Watson (Te Kata Thomp-
9	11/159	Lease	12 January, 1911	Murimotu 52 2A	son). Hoani Moutoa and others to S.
10	11/165	Sale	••	Kai-iwi 6D	Strauchan (G. Hutchison). Moepuke Ngaone and another to H. Robinson (C. E. Mackay,
11	11/225	,,		Waitara, Section 14, Block I	Esq.). Tamihana te Karu and another to J. G. Glassford (Standish and Star dick)
12	11/268	,,	18 August, 1911	Rangiwaea 4E 2D	Standish). H. Tuterangi and another to Janet Ramsay Craig (Armstrong and Craig).
13	11/275	Lease	15 June, 1912	Waimarino 3J	Te Waonuiatane and another to Tira Koroheke (T. A. Harris).
14	12/13	"	30 November, 1911	" 4a No. 3	Raina Whitia to G. W. Hender- son (T. A. Harris, Esq.).
15	12/23	Sale	26 January, 1912	Ngaparoa No. 2	Henare Pumipi to T. A. Low
16	12/36	Lease	29 October, 1911, &c.	Waimarino 3L (part)	(G. Hutchison, Esq.). Matchaere Mangumangu and others to C. McDonnell (W. H. Tustin).
17	12/37	Timber grant	12 January, 1912	Raetihi 2B No. 3	Atarea Taiwhati to the Patiki Sawmill Company (W. Tustin).
18	12/38	Lease	26 October, 1911	,, 2в За	Te Pehi te Opetini to John Chase (W. H. Tustin, Esq.).
19	12/39	Timber grant	25 ,, 1911	" 2B 3A (part)	Te Pehi te Opetini to the Pakihi Sawmill Company (W. H. Tus- tin).
20	12/40	??	25 " 1911	" 2в 3в	Te Warepa and others to the Pakihi Sawmilling Company (W. H. Tustin).
21	12/57	Sale	2 February, 1912	Nukumaru le le	Hona Kahukaka to Catherine G. Handley (Barnicoat, Treadwell, and Gordon).
22	12/58	Lease	22 " 1912	Raketapauma 1н (part)	Rapera Waiata to G. W. Hender- son (C. E. Mackay, Esq.).
23	12/70	Sale	15 " 1912	Awarua 3b 2j No. 3	Whareherehere to R. J. Gibbs (Arrowsmith and Loughnan).
24	12/81	Lease	20 October, 1911	Ohinepuhiawe 141в No. 3	Wae Parera to Harenui Waenga Wereta (Bell, Gully, Bell, and Myers).
25	12/82	»» · ·	20 ,, 1911	" 141в No. 4	Kereama te Ngako and others to Harenui Waenga Wereta (Bell, Gully, Bell, and Myers).
26	12/83	",	1 March, 1912	Raetihi 2в 2с 2в	Ngawini te Wao and others to T. A. Harris (T. A. Harris).
27	12/84	"	1 " 1912	" 2в 2с 2а	Te Waonui-a-Tane to T. A. Harris (T. A. Harris, Esq.).
28	12/94	,,	19 and 24 October, 1911	Maraetaua 3b 3 (part)	Atareta Metapere to R. H. Bad- deley (Marshall and Hutton).
29	12/113	Sale	3 February, 1912	Waimarino 3k (part)	Te Moke Makatea to Norman Graham Armstrong (Armstrong and Craig).
30	12/186	Lease	16 December, 1911	Ngapakihi 20	Heperi Pohe to Ellenor Carter (Barnicoat, Treadwell, and Gor- don).
31	12/190	Timber grant	28 November, 1911	" 2е	Mihi te Kaioroto and others to Francis John Carter.
32	12/191	"	28 " 1911	" 2D	Haitana te Kauhi and others to Francis J. Carter (Armstrong and Craig).
33	12/192	Sale	23 May, 1912	Waimarino 3N 2 (part)	Raureti Kakahi to Peter Thomp- son (Armstrong and Craig).
34	12/197	Lease	4 June, 1912	Awarua 2c No. 4	Paora Hurunui and others to Rosamond A. James (Armstrong
· 1	F	e till l	I		and Craig).

3431

3432

THE NEW ZEALAND GAZETTE.

[No. 88

APPLICATIONS FOR CONFIRMATION OF ALIENATIONS-	-continued.
---	-------------

No.	Record No.	Natur of Alienat		Date.		Name of Land.	Names of Parties.
				ADJOURNED	APP	LICATIONS-continued.	
35	12/198	Lease	•••	2 May, 1912	••	Awarua 2c No. 8	Tekoteko Hohepa and others to Rosamond A. James (Arm- strong and Craig).
36	12/205	19	••	13 , 1912	••	Takahangapounamu No. 2A (part)	Pita te Tohe to Thomas H. Green (Burnett, McBeth, and Hogg).
37	12/261	Sale	••	14 August, 1912	••	Kahakaha 2B	Raukura te Mana to John O'Leary (Armstrong and Craig).
38	12/264	»» ·	••	4 March, 1912	••	Waimarino 3H	Hoani Turehu to Pihopa Turehu (Armstrong and Craig).
39	12/296	Lease	••	30 ,, 1912	••	Raetihi 2B 2A	Kaihinu Ketewakaniwa and an- other to Annie Lebanna Harris (T. A. Harris, Esq.).
40	12/307	Sale	••	2 October, 1912	••	Mangawhero West 24	Atareta te Paea and others to Jessie Campbell Polson (Arm- strong and Craig).

APPLICATIONS IN TERMS OF SECTION 341 OF THE NATIVE LAND ACT, 1909, THAT & MEETING OF ASSEMBLED OWNERS BE SUMMONED.

No.	Record No.	Nature of Proposed Alienation.		Name of Land.			Names of Parties.		
41	11/62	Lease		Kaimanawa le			Native owners and J. E. Grace.		
42	11/64	,,		Te Kopiha Block	••	••	22 22		
43	11'/65	,,		Te Whataroa Block	••		22 23 23 24 24 24 24 24 24 24 24 24 24 24 24 24		
44	11/81	,,	••	Mangaohane No. 1	••	••	Native owners and Frederick George Wil liams (Richmond Davies, Esq.).		
45	11/143	Lease or sale	••	Waimarino A No. 21	••	••	Native owners and F. A. Barker and G. P Finlay (Broadfoot and Finlay).		
46	11/161	Sale or lease	••	" B No. 3B	••	••	Native owners to vest in Actea Distric Maori Land Board (Maui Onekura).		
47	11/162	,,		" A No. 21	••	••	Ditto.		
48	11/196	>>	••	Ohura South D, Section	n 2	••	Native owners and Watkins Bros. (Alfree Yates).		
49	11/273	Timber grant	••	Ngapakihi 3D	••	••	Native owners and Francis John Carte (Barnicoat, Treadwell, and Gordon).		
50	12/86	Lease	••	Te Auroa No. 3 Block	••	••	Native owners and Job Hartwell (Barn coat, Treadwell, and Gordon).		
51	12/93	. 37 • •	•• •	Motukawa 2B 3D	••		Native owners and Pikirangi Wereta (Tiak Reweri).		
52	12/207	Timber grant	••	Ngapakihi No. 1	••	••	Native owners and William George Pearc (T. A. Harris, Esq.).		
53	12/209	Lease	••	Ohura South D No. 5B	••	••	Native owners and Watkins Bros. (Alfree Yates).		

APPLICATIONS FOR CONFIRMATION OF ALIENATIONS UNDER THE NATIVE LAND ACT, 1909.

No.	Record No.	Nature of Alienation.		Date.	Name of Land.	Names of Parties.
~				NEW APPI	LICATIONS.	
54	12/336	Sale	•••	16 September, 1912	Motukawa 24 No. 4	Rangipoa Waikari to Patience Tait (Arrowsmith and Lough- (nan).
55	12/338	Lease	••	5 " 1912	Waitara, Section 25, Block	Taura Haare and others to A. Syme (R. Clinton Hughes, Esq.).
56	12/339	Sale		26 " 1912	Hui District, Section 64	Thomas Freeman and others to D. H. Bishop (the Public Trustee).
57	12/340	Lease		22 May, 1912	Waimarino 3n No. 1	Ngamimi te Mangumamu to Maud A. Harris (T. A. Harris, Esq.).
58	12/341	, >>	••	19 October, 1912	Waitara West Subdivision, Subdivisions A and B, Section 82	Roka Pohimana to Hokipoa Pehi- mana (D. Hutchen, Esq.).
59	12/343	,,	••	9 November, 1912	Kai-iwi 5E No. 3	Tutira Waaka to H. H. Wimsett (W. R. Borlase).
60	12/349	,,		16 October, 1912	Awarua 1 No. 2, West H No. 3	Rangiwhakahua to Arthur Bland (Bullock, Currie, and Douglas).
61	12/350	>>	••	26 " 1912	Awarua 1a No. 2, West H No. 3	Hiromena Pirato and another to Arthur Bland (Bullock, Currie, and Douglas).
62	12/351	Sale	••	19 " 1912	Pouwhakarua 1D	Pene Pirere to Elizabeth Woolston (Bullock, Currie, and Douglas).
63	12/355	Lease	••	26 June, 1912	Каракара 6в 2	Wereroa Kingi to Roy James Campion (Marshall and Hutton).
64	12/357	"	••	27 November, 1912	Te Auroa No. 2	Te Ariki Heremia to Gregor Mc Gregor (Marshall and Hutton).

THE NEW ZEALAND GAZETTE.

APPLICATIONS FOR CONFIRMATION OF ALIENATIONS UNDER THE NATIVE LAND ACT, 1909-continued.

No.	Record No.	Natu of Aliena			Date.		Name of Land.	Names of Parties.		
	NEW APPLICATIONS—continued.									
6 5	12/358	Lease]	2 7]	November,	1912	Te Auroa No. 3	Tungou Taumumu to Gregor Mc		
66	12/360	"		2	,,	1912	Motukawa 2в No. 12	Gregor (Marshall and Hutton) Moetatua te Whakakaheke to J Anderson (Marshalland Hutton)		
67	12/361	**		2	"	1912	" 2в No. 8	Moetatua te Whakakaheke to É W. Anderson (Marshall and		
68	12/362	"		6	"	1912	Waipu 4A lE (part)	Hutton). Reremoana te Tohikura to Wire Reremoana (Marshall and Hut ton).		
69	12/363	Sale	••	18	**	1912	Awarua 4A 3c No. 1 (part)	Te Mate Parae Piwhara to Rober William Smith (Marshall and Hutton).		
70	12/364	,,	••	18	"	1912	Kai-iwi 54 (part)	Te Mateone Mokai Kereru te Samuel Hunter Wilson (Mar shall and Hutton).		
71	12/365	,,		29	,,	1912	Ruatangata 2G 3D	Tutira Waaka and others to Ross Allan Campion (Marshall and Hutton).		
72	12/366	Lease		17 J	July, 1912	••	Otiranui 4ĸ	Rehara Topine and others to Eveline Charlotte Bennet (Bar nicoat, Treadwell, and Gordon)		
73	12/368	Sale		2 1	November,	1912	Mangawhero West 2B No. 2 (part)	Tamehana te Koiti to Jessie Campbell Polson (Barnicoat Treadwell, and Gordon).		
74	12/369	"		23	,,	1912	Awarua No. 3c, Subdivi- sion 2	Puau Rangipo and others to Robert William Smith (Barni coat, Treadwell, and Gordon).		
75	12/370	"	•••	24 (October, 19		Awarua 4A 3c No. 8c	Ngahui Hiha to Mary S. McDon- nell (Barnicoat, Treadwell, and Gordon).		
76	12/371	Lease		30 I	November,	1912	Kai-iwi 6c 2a	Te Ono Parao to Julia Ross (Barni coat, Treadwell, and Gordon).		
77	12/372	Sale		11	,,	1912	,, 6ғ5в	Pirihira Peina to Albert Goldsbury (Barnicoat, Treadwell, and Gor don).		
78	12/373	Lease		16 8	September,	1912	Waimarino A No. 14	Kohama Hurutara to Peter Chap man Murray (Armstrong and Craig).		
79	12/374	Sale	••	31 .	August, 19	12	,, 3т	Matchaere Mangumangu to Pete Chapman Murray (Armstron, and Craig).		
80	12/375	>>		19 1	May, 1912	••	" 4A 4 (part)	Te Moke Makatea and another to John McDonald (Armstrong and		
81	12/376	Lease		11 1	November,	1912	" 3n No. I (part)	Thompson (Armstrong and		
82	12/377	Sale	••• ;	28	"	1912	Kahakaha 2B	Craig). Raukura te Mana and others t John O'Leary (Armstrong and Craig).		
82A	12/380	22		29	,,	1912	Tuakira 2g	Crarg). Rawiria Hoeroa to Margaret T O'Neill (Barnicoat, Treadwell and Gordon).		

Application in Terms of Section 230 of the Native Land Act, 1909, for the Consent of the Governor in Council to Mortgage.

No.	Record No.	Nature of Proposed Alienation.	Name of Land.	Names of Parties.		
83	12/859	Mortgage	Ngaurukehu A No. 8	Gregor Duncan McGregor to Norman Fitzherbert (Marshall and Hutton).		

Applications in Terms of Section 341 of the Native Land Act, 1909, that Meetings of Assembled Owners be summoned.

No.	Record No. Nature of Proposed Alienation.		Name of Land.	Names of Parties.	
84	12/344	Lease	Puketarata No. 1	Native owners to Ethel Elizabeth Allen (Watt and Cohen).	
85	12/345	Sale	Puketapu Block, West Taupo S.D.	Native owners to Arthur Edward Whyte (Travers, Campbell, and Peacock).	
86	12/346	",	" "	Native owners to Agnes Whyte (Travers, Campbell, and Peacock).	

THE NEW ZEALAND GAZETTE.

Applications in Terms of Section 341 of the Native Land Act, 1909, that Meetings of Assembled Owners be summoned—continued.

No.	Record No.	Nature of Proposed Alienation.	Name of Land.	Names of Parties.		
87	12/347	Sale	Puketapu Block, West Taupo S.D	Native owners to Blair Whyte (Travers, Campbell, and Peacock).		
88	12/348	33	<u>97</u> 93 · ·	Native owners to Edward McHattie (Travers, Campbell, and Peacock).		
89	12/352	Lease	Waimarino F	Native owners to Rangi Manawanui Rangi- nui (Marshall and Hutton).		
90	12/353	,,	" 5в No. 2	Native owners to Tarete Ranginui (Mar- shall and Hutton).		
91	12/354	,, ,, ,,	" Reserve A No. 12	Native owners to William Coffin (Marshall and Hutton).		
92	12/367	Sale	Maungakaretu 5B 2B 2c	Native owners and John Morrell Bristowe Collier (Barnicoat, Treadwell, and Gor- don).		
93	12/378	,,	Puketotara 2B No. 2	Native owners and James Gilbert Burnet (Armstrong and Craig).		
94	12/379	,,	" 2с 2в	Native owners and George Kellick Wil- liams (Armstrong and Craig).		

Notice of Meeting of Owners under Part XVIII of the Native Land Act, 1909. Notice of Meeting of Owners under Part XVIII of the Native Land Act, 1909.

posed resolution :

REGULATION No. 48.

THE Maori Land Board for the Tokerau Maori Land District hereby notifies that a meeting of the owners of Waima North A No. 6A will be held, in pursuance of Part XVIII of the Native Land Act, 1909, at Kaikohe on Thursday, the 18th day of December, 1912, at 2 o'clock in the afternoon, for the purpose of considering the following proposed resolution :--

"That the said land be sold to R. N. Blennerbasset for the sum of £1 5s. per acre."

Dated at Auckland this 27th day of November, 1912.

W. DINNIE, President.

BANKRUPTCY NOTICES.

In Bankruptcy.

In the estate of JOHN SLOAN, of Matawai, Settler. $\sum_{i=1}^{n} \begin{array}{c} \text{OTICE is hereby given that a first and final dividend} \\ \text{of 3s. 4d. in the } \pounds \text{ is now payable at my office, Lowe} \end{array}$

JOHN COLEMAN,

Deputy Official Assignee. Gisborne, 15th November, 1912.

In Bankruptcy.—In the Supreme Court, holden at New Plymouth.

NOTICE is hereby given that JAMES WHITE HARDING, of Hawera, Stock-dealer, was this day adjudged bankrupt; and I hereby summon a meeting of creditors to be holden at my office, Borough Chambers, on Friday, the 2nd day of December, 1912, at 2 o'clock p.m.

C. A. BUDGE, Deputy Official Assignee.

Hawera, 30th November, 1912.

Street.

In Bankruptcy.—In the Supreme Court, holden at Blenkeim.

NOTICE is hereby given that THOMAS PUGH and LLEWELLXN PUGH, trading as Pugh Bros. of Picton, Builders, were this day adjudged bankrupt; and I hereby summon a meeting of creditors to be holden at Picton on Friday, the 6th day of December, 1912, at 12 o'clock noon.

R. WANDEN, Deputy Official Assignce. Blenheim, 26th November, 1912. In Bankruptcy.—In the Supreme Court, holden at Christchurch.

REGULATION No. 48.

THE Maori Land Board for the Tokerau Maori Land

District hereby notifies that a meeting of the owners of Waima North A No. 6D will be held, in pursuance of Part XVIII of the Native Land Act, 1909, at Kaikohe on Thursday, the 19th day of December, 1912, at 2 o'clock in the afternoon, for the purpose of considering the following pro-

"That the said land be sold to R. N. Blennerhasset for the sum of £1 5s. per acre."

Dated at Auckland this 27th day of November, 1912.

NOTICE is hereby given that ROBERT PITCAITHLY, of Christchurch, Shipping Agent, was this day adjudged bankrupt; and I hereby summon a meeting of creditors to be holden at my office on Monday, the 9th day of December, 1912, at 2.30 o'clock in the afternoon. J. EVANS,

Official Assignee.

W. DINNIE,

President.

In Bankruptcy.-In the Supreme Court, holden at Invercargill.

NOTICE is hereby given that ARCHIBALD GRUBB DRUMMOND, of Invercargill, Motorman, was this day adjudged bankrupt; and I hereby summon a meeting of creditors to be holden at my office on Thursday, the 5th day of December, 1912, at 2.30 o'clock p.m.

CHARLES B. ROUT, Deputy Official Assignce.

Invercargill, 29th November, 1912.

Christchurch, 3rd December, 1912.

LAND TRANSFER ACT NOTICES.

EVIDENCE of the loss of Lease in Perpetuity No. 379, Vol. 79, folio 160, of the Register-book, in favour of JOHN HOULSTER, of Avoca, Northern Wairoa, Settler, for Section 7, Block I, of the Maungaru Survey District, having been lodged with me, and application made to register transmission of such lease in perpetuity to GYSBERTUS WIL-HELMUS VAN DIJK, of Mangawhare, Roman Catholic Priest, notice is hereby given of my intention to register transmission accordingly at the expiration of fourteen days from the date of the *Gazette* containing this notice.

from the date of the *Gazette* containing this notice. Dated the 28th day of November, 1912, at the Lands Registry Office at Auckland.

THOS. HALL, District Land Registrar.

NOTICE is hereby given that the parcels of land hereinafter described will be brought under the provisions of the Land Transfer Act, 1908, unless caveat be lodged forbidding the same within one month from the date of the Gazette containing this notice.

5113. JOHN HENRY GITTOS and BENJAMIN FRANK GITTOS.—Part Allotment 5, Section 18, City of Auckland (Swanson Street), containing 9.8 perches. Occupied by weekly tenants. Plan 6938. 5267. ADAM MADILL.—Part Allotment 14, Parish of Tuakau, containing 17 acres and 6.7 perches, together with a right-of-way 33 ft. wide over other part of said Allotment 14.

a right-of-way 33 ft. wide over other part of said Allotment 14. Occupied by Charles Edward Finch, John Enright, Herbert Hilton Cheeseman, and the Applicant. Plan 7714. 5350. SARAH JANE McCRYSTAL.—Parts Allotment 23, Parish of Wairoa, containing together 274 acres 1 rood 10.2 perches, together with a right-of-way 100 links wide over other part of said Allotment 23. Occupied by James Mc-Knight and the Applicant. Plan 7786.

Diagrams may be inspected at this office. Dated this 3rd day of December, 1912, at the Lands Registry Office, Auckland.

THOS. HALL, District Land Registrar.

NOTICE is hereby given that the parcels of land herein-after described will be brought under the provisions of the Land Transfer Act, 1908, unless caveat be lodged forbidding the same on or before the 6th day of January, 1913.

Application 4498 (Provisional Plan 146/930). JOHN HOLMES.—3 acres and 30.9 preches, part Section 3, Kai-warra District. Occupied by Henrietta Ashworth. Application 4551 (Provisional Plan 1094). ELEANOR CAROLINE RIDDIFORD, EDWARD VIVIAN RIDDI-FORD, DANIEL HENRY STROTHER RIDDIFORD, ERIC LESLIE RIDDIFORD, and OLIVER ASHBY BUNNY.—411 acres 2 roods 26 perches, part Section 149, Township of Sandon. Occupied by Applicants. Diagrams may be imported at this office

Diagrams may be inspected at this office. Dated this 5th day of December, 1912, at the Lands Registry Office, Wellington.

G. G. BRIDGES, District Land Registrar. 744

NOTICE is hereby given that the parcel of land hereinafter described will be brought under the pro-visions of the Land Transfer Act, 1908, unless caveat be lodged forbidding the same within one month from the date of the Gazette containing this notice.

1488. JOHN INGRAM.-3 acres and 13.05 perches, part of Section 83, Waimea East. Occupied by Applicant. Diagram may be inspected at this office

Dated this 30th day of November, 1912, at the Lands Registry Office, Nelson.

W. JOHNSTON, District Land Registrar.

E VIDENCE having been furnished of the loss of certifi-cate of title, Vol. 11, folio 85, comprising Section 23, Block III, Waitakere Survey District, whereof JOHN MOWAT and WILLIAM HARPER, both of Charleston, Miners, are the registered proprietors, and application having been made to me to issue a provisional certificate of title, I hereby give notice that I will issue such provisional certificate at the expiration of fourteen days from the date of the *Gazette* con-taining this notice. taining this notice.

Dated at the Lands Registry Office, Nelson, this 3rd day of December, 1912.

W. JOHNSTON. District Land Registrar.

PRIVATE ADVERTISEMENTS.

NOTICE.

UNDER THE COMPANIES ACT, 1908.

NOTICE is hereby given, in pursuance of section 266, subsection (4), of the above Act, that the companies enumerated in the Schedule hereunder have been struck off the Register for the District of Otago.

Schedule.

- The Cairntrodlie Gold-dredging Company (Limited). The Stillwater Creek Gold-dredging Company (Li-1900/86. 1900/92. mited).
- The Miners' Lead Gold-dredging Company (Li-1900/96. mited).
- 1900/97. The Ponsonby Gold-dredging Company (Limited). 1900/100. The Golden United Dredging Company (Limited). 1900/101. The Hokitika Extended Dredging Company (Li
 - mited).
- 1900/103. The Cornish Point Gold-dredging Company (Limited). 1900/104. The El Dorado Gold-dredging Company (Limited).
- 1900/111. The No Town No. 2 Gold-dredging Company (Li-
- mited). 1900/116. Sheddon's Waikaka Freehold Gold-dredging Com-

- 1900/110. Sneddon's Walkaka Freehold Gold-dredging Company (Limited).
 1900/123. Davis Bend Dredging Company (Limited).
 1900/124. Malone's Beach Dredging Company (Limited).
 1900/126. The Marsden Lead Gold-dredging Company (Limited).

- mited).
 1900/130. W. R. Cameron and Co. (Limited).
 1900/132. The Victory Gold-dredging Company (Limited).
 1900/134. The Extended Fourteen-mile Beach Gold-dredging Company (Limited). 1900/136. The Fox's Creek Dredging Company (Limited). 1900/137. The South Island Prospecting Company (Limited).
- Dated at the office of the Assistant Registrar of Companies, at Dunedin, this 28th day of November, 1912.
 - J. MURRAY,

Assistant Registrar of Companies.

NOTICE.

THE BRITISH EMPIRE TRADING COMPANY (LIMITED) hereby give notice, in accordance with the Companies Act, 1903, that the registered office of the company is now situated at 5 and 7 Willeston Street, in the City of Wellington, in the Colony of New Zealand. Dated the 1st day of October, 1912.

C. B. RUSSELL, Attorney for the said Company.

CLARTON, HODGSON, AND CO. (LIMITED).

In the matter of the Companies Act, 1908; and in the matter of Clarton, Hodgson, and Co. (Limited).

N OTICE is hereby given, pursuant to the above Act, that the office of CLARTON, HODGSON, AND CO. (LIMITED), where legal process of any kind may be served upon it and notices of any kind may be addressed or delivered, is situate at Nos. 4 to 8 Cuba Street, in the City of Wellington. Dated this 14th day of November, 1912.

D. A. CRAIG,

Attorney for the said Company. Ernest C. Levvey, Solicitor, Wellington. 761

THE COMPANIES ACT, 1908.

N OTICE is hereby given that MILNES (LIMITED), of Huddersfield, Yorkshire, England, intend to carry on business in New Zealand at Peep o' Day, in the County of Kiwitea (Sections 60, 65, and 66, Block VI, and Section 58, Block VII, Apiti Survey District). Dated this eighth day of November, one thousand nine hundred and twelve (1912).

FREDERIC P. MYERS, G. A. W. HIRST, Attorneys. 766

Frank F. Haggitt, Solicitor, Feilding.

OPOTIKI COUNTY COUNCIL.

THE MOTOR REGULATION ACT, 1908.

THE Council of the County of Opotiki hereby gives public notice that at a special meeting of the Council held on the 27th day of November, 1912, the said Council resolved that the above Act be brought into operation in the Opotiki District on the 1st day of January, 1913. Dated at Opotiki this 28th day of November, 1912.

ALAN P. DAY, County Clerk.

777

DISSOLUTION OF PARTNERSHIP.

N OTICE is hereby given that the Partnership heretofore subsisting between the undersigned, CLARENCE HAR-VEY MILLS and PERCY EDWIN MILLS, carrying on business at Brightlands, Pelorus Sound, as Sheepfarmers, has been dissolved by mutual consent.

The business will hereafter be carried on on his own account by the said CLARENCE HARVEY MILLS, who will pay and dis-charge all the debts and liabilities of the late firm.

All debts owing to the late firm must be paid to the said

CLARENCE HARVEY MILLS, whose receipt alone will be a suffi-cient discharge for the same. Dated at Blenheim this 20th day of November, 1912.

C. H. MILLS. P. E. MILLS.

778

783

786

787

'McCallum and Mills, Solicitors, Blenheim.

NOTICE is hereby given that the Partnership heretofore subsisting between the HAYWARD'S PICTURE ENTER-PRISES (LIMITED), ERNEST DE TOURRET, and GERALD HEATLEY BOULT, carrying on business as Animated Picture Proprietors at Whangarei, under the style or firm of "West's Pictures," has been dissolved as from the eleventh day of October, one thousand nine hundred and twelve, as far as concerns the said GERALD HEATLEY BOULT, who retires from the said firm.

Dated the 20th day of November, 1912.

ERNEST DE TOURRET.

Witness to signature of Ernest de Tourret—Hugh C. Rishworth, Solicitor, Whangarei.

FLORENCE HAYWARD. E. RIGHTON.

The common seal of Hayward's Picture Enterprises (Li-mited) was hereto affixed by order of the Board of Directors by Florence Hayward and Edward Joseph Righton, two of the directors thereof, this 20th day of November, 1912, in the presence of—D. Holmes, Clerk, Christchurch.

G. H. BOULT.

Witness to the signature of Gerald Heatley Boult-L. T. Pickmere, Solicitor, Whangarei. 779

KARANGAHAKE GOLD-MINING COMPANY (LIMITED) (IN LIQUIDATION).

NOTICE is hereby given that a general meeting of the above-named company will be held at the office of the Liquidator, 5 Hobson Buildings, Shortland Street, Auck-land, on Thursday, the 12th day of December, 1912, at 3 o'clock p.m., for the purpose of laying before such meeting the Liquidator's account, showing his acts and dealings, and the manner in which the winding-up of the company has been conducted and its assets disposed of. Dated at Auckland this 26th day of November, 1912.

780 .

HENRY J. LEE Liquidator.

SILVERSTREAM LAND COMPANY (LIMITED), (IN LIQUIDATION).

A^T an extraordinary meeting of shareholders held on the 1912, the following resolution was passed and confirmed respectively :-

"That this company be wound up voluntarily under the provisions of the Act."

E. R. DYMOCK Liquidator. 781

ASSIGNED ESTATE.

In the matter of the assigned estate of A. S. CLARKE AND Co., trading as "Clarke, Staples, and Co.," Wellington.

A LL claims in the above estate must be rendered to the undersigned on or before Wednesday, the 7th January, 1913, otherwise they will be excluded from participating in the distribution of assets.

GOLD AND ARCUS, Trustees.

153-5 Featherston Street, Wellington.

CANTERBURY COLLEGE AND CANTERBURY AGRI-CULTURAL COLLEGE ACT, 1896, AND CANTER-BURY COLLEGE AND CANTERBURY AGRICUL-TURAL COLLEGE AMENDMENT ACT, 1910.

ELECTION OF MEMBERS TO THE BOARD OF GOVERNORS.

PARLIAMENTARY Roll: One vacancy. The Hon. E. C. J. Stevens, Christchurch, being the only candi-date nominated, is duly elected.

Agricultural and Pastoral Association's Roll (South Canter-bury Ward): One vacancy. Mr. R. H. Rhodes, of Blue-cliffs, St. Andrews, being the only candidate nominated, is duly elected.

R. E. ALEXANDER,

Returning Officer.

MEDICAL REGISTRATION.

THOMAS MILES BEALE, Mem. R. Coll. Surg. Eng. 1885, now residing in Wellington, hereby give notice that I intend applying on the 4th January next to have my name placed on the Medical Register for the Dominion of New Zealand; and that I have deposited the evidence of my qualification in the office of the Registrar-General.

THOMAS MILES BEALE.

784

Dated at Wellington 3rd December, 1912.

MEDICAL REGISTRATION.

JOHN CORMACK SIMPSON, M.B., Bac. Surg., 1910, Univ. Edin., now residing at Porirua, Wellington, hereby give notice that I intend applying on the 4th Janu-ary next to have my name placed on the Medical Register for the Dominion of New Zealand; and that I have deposited the evidence of my qualification in the office of the Registrar-General.

JOHN CORMACK SIMPSON.

Dated at Wellington 3rd December, 1912. 785

NOTICE is hereby given that the Partnership heretofore existing between MICHAEL JOHN BURKE, ARTHUR BURT, and PERCY DISERENS, carrying on business at The Lake Station, Nelson, as Sheep-farmers, has, as on and from this date, been dissolved by mutual consent. Dated this 23rd day of November, 1912.

M. J. BURKE • ARTHUR BURT. PERCY DISERENS.

N OTICE is hereby given that the Partnership heretofore carried on between us, the undersigned, JAMES GEORGE BENNETT and ROBERT READY, at Wellington, in the trade or business of Cordial-manufacturers, is dissolved as from the date hereof.

date hereof. The business will henceforth be carried on by the said ROBERT READY, who will receive all debts and discharge all liabilities owing to or by the late firm respectively. Dated at Wellington this thirtieth day of November, one

thousand nine hundred and twelve.

J. G. BENNETT. R. READY.

THE Partnership hitherto existing between WALTER LITCHFIELD, FREDEBICK ERNEST LITCHFIELD, and RODERICK GORDON LITCHFIELD, as Sheep-farmers at Dol-seran, Manaroa, Pelorus Sound, New Zealand, has this day been dissolved by mutual consent. All moneys due to the late firm will be payable to and all debts of the firm paid by the remaining partners, WALTER LITCHFIELD and RODERICK GORDON LITCHFIELD. Dated at Manaroa this 14th day of November, 1912.

Dated at Manaroa this 14th day of November, 1912.

W. LITCHFIELD. FRED. E. LITCHFIELD.

RODERICK GORDON LITCHFIELD.

Witness to signatures of Walter Litchfield, Frederick Ernest Litchfield, and Roderick Gordon Litchfield.—J. R. 788 782 | Baigent, P.M., Manaroa.

THE Partnership hitherto existing between THOMAS PROSSER and DAVID WILLIAM PROSSER, carrying on business at Leeston as Farmers, is hereby dissolved as from the 1st day of July, 1911, by mutual consent. Dated this thirtieth day of November, one thousand nine

hundred and twelve.

THOMAS PROSSER. DAVID W. PROSSER. 789

Witness-J. H. Prosser, Farmer, Leeston.

TUAPEKA COUNTY COUNCIL.

REGISTRATION OF MOTORS.

PUBLIC notice is hereby given that at a meeting of the Tuapeka County Council held at the Council Chambers, Lawrence, on the 27th day of November, 1912, the following resolution was passed, viz. :-

resolution was passed, viz. :--"That the Tuapeka County Council, being the registering authority under the provisions of the Motor Regulation Act, 1908, for the district of the County of Tuapeka, hereby re-solves that Part II of the Motor Regulation Act, 1908, shall be brought into operation within the said district on and after the 1st day of January, 1913." Further, "That a fee of ten shillings be charged upon the registration of any motor having not less than four wheels, and a fee of five shillings upon motors having less than four wheels."

Lawrence, 28th November, 1912.

	JOHN J. WOODS,
790	Clerk, Tuapeka County Council.

In the matter of the Companies Act, 1908; and of NORROW AND COMPANY (LIMITED).

AND COMPANY (LIMITED). N OTICE is hereby given that a petition for the winding-up of the above-named company by the Supreme Court was, on the 28th day of November, 1912, presented to His Honour Sir Robert Stout, K.C.M.G., Chief Justice of the Supreme Court, by I. J. ROTHSCHILD AND COMPANY (LIMITED), a company incorporated under the said Act, having its regis-tered office at Nos. 235 and 237 Lambton Quay, in the City of Wellington, Jewellery Merchants, and MANDEL, HARRIS, AND CARE, of Grey Street, in the City of Wellington, Jewellery Merchants, creditors of the said company. And the said petition is directed to be heard before a Judge of the said Court at Wellington on Friday, the 13th day of December, 1912, at 10 o'clock in the forenoon; and any creditor or contributory of the said company desirous to oppose the making of an order for the winding-up of the said company under the above Act should appear at the time of hearing, by himself or his counsel, for that purpose; and a copy of the petition shall be furnished to any creditor or contribu-tory of the said company requiring the same, by the under-signed, on payment of the regulated charge for the same. YOUNG AND TRIPE,

YOUNG AND TRIPE, Solicitors for the Petitioners.

National Chambers, Grey Street, Wellington. 791

JOURNAL OF THE DEPARTMENT OF AGRICULTURE.

PUBLISHED MONTHLY.

SUBSCRIPTION, 28. 6D. PER ANNUM, INCLUDING POSTAGE. SINGLE COPY, 6D.

S UBSCRIPTIONS should be forwarded by postal note or stamps (preferably the former) to the Editor, Publication Section, Department of Agriculture, Welling-ton. Subscribers should furnish full name and address.

TNDEX TO THE LAWS OF NEW ZEALAND.

BROUGHT UP TO THE END OF 1910.

PRICE, 10s. 6D.

Send order to GOVERNMENT PRINTER, Wellington.

GEOLOGICAL AND MINING PUBLICATIONS.

THE following Works, published under the authority of the Government, are now on sale at the Stationery Department, Wellington, and will be transmitted at the published price to any address in the Dominion :--

GEOLOGICAL BULLETIN No. 1: The Geology of the Hokitika Sheet, North Westland Quadrangle. By Dr. BELL. 2s. 6d.

- GEOLOGICAL BULLETIN No. 2: The Geology of the Area covered by the Alexandra Sheet, Central Otago Division. By Dr. BELL. 2s. 6d.
- GEOLOGICAL BULLETIN No. 3: The Geology of the Parapara Subdivision, Karamea, Nelson. By DR. BELL. 2s. 6d.
- GEOLOGICAL BULLETIN No. 4: The Geology of the Coromandel Subdivision, Auckland. By COLIN FRASER, assisted by J. H. ADAMS. Price, 2s. 6d.
- GEOLOGICAL BULLETIN No. 5: The Geology of the Cromwell Subdivision, Western Otago. By the Cromwell Subdivision, JAMES PARK. Price, 28. 6d.
- GEOLOGICAL BULLETIN No. 6: The Geology of the Mikonui Subdivision, North Westland. By P. G. MORGAN. 28. 6d.
- GEOLOGICAL BULLETIN No. 7: The Geology of the Queenstown Subdivision, Western Otago Divi-sion. By JAMES PARK, F.G.S. 2s. 6d.
- GEOLOGICAL BULLETIN No. 8: The Geology of the Whangaroa Subdivision, Hokianga Division. By J. M. BELL and E. DE C. CLARKE. 28. 6d.
- GEOLOGICAL BULLETIN No. 9: The Geology of the Whatatutu Subdivision, Raukumara Division, Poverty Bay. By JAMES HENRY ADAMS. 2s. 6d.
- GEOLOGICAL BULLETIN No. 10: The Geology of the Thames Subdivision, Hauraki, Auckland. By COLIN FRASER. 2s. 6d.
- GEOLOGICAL BULLETIN No. 11 : The Geology of the Mount Radiant Subdivision, Westport Division. By ERNEST JOHN HERBERT WEBB. 2s. 6d.
- GEOLOGICAL BULLETIN : A Geological report on the Franz Josef Glacier. By JAMES MACKINTOSH BELL. 28. 6d.
- THE FIRST GOLD-DISCOVERIES IN NEW ZEALAND. 6d.
- MINING HANDBGOK OF NEW ZEALAND. With Maps and Illustrations. Demy 8vo. Paper cover, 2s. 6d.; cloth boards, 5s.
- MINING AND ENGINEERING AND MINERS' GUIDE. By H. A. GORDON, Assoc. M.I.C.E., In-specting Engineer. Copiously illustrated. Royal 8vo. Cloth, 10s.
- EOLOGICAL SURVEY OF NEW ZEALAND. Reports for 1879-80, 1881, 1882, 1887-88, 1888-89, 1889-90, 1890-91, and 1892-93. Royal 8vo. 2s. 6d. each. Later reports are contained in Mining Re-GEOLOGICAL ports each year.

Orders should be addressed to-

GOVERNMENT PRINTER, Wellington

THE PATENTS, DESIGNS, AND TRADE - MARKS ACT, 1911.

PRICE, 1s. 6D.

Y OPIES of the above Act, which comes into force on the 1st July next, are now procurable from the GOVERNMENT PRINTER,

Wellington.

THE NEW ZEALAND GAZETTE.

S UBSCRIPTIONS. — The subscription is at the rate of 33s. per annum, including postage, PAYABLE IN ADVANCE. A less period than three months cannot be subscribed for.

Single copies of the Gazette, 6d. each.

Advertisements are charged at the rate of 6d. per line for the first insertion, and 3d. per line for the second and any subsequent insertion.

Statements under the Mining Act are uniformly charged 23s.

All advertisements should be written on one side of the paper, and signatures, &c., should be written in a legible hand.

The number of insertions required must be written across the face of the advertisement.

The New Zealand Gazette is published on Thursday evening in each week, and notices for insertion must be received by the Government Printer before 3 o'clock of the day preceding publication.

Communications should be addressed to the GOVERN-MENT PRINTER, Wellington, to whom post-office moneyorders should be made payable. Cheques should be crossed "Public a/c," and exchange added.

Postage or duty stamps cannot be received in payment from any place at which postal notes or post-office orders are issued.

Prepayment may be demanded in any case. In order to prevent delay in publication, a sufficient remittance should accompany every advertisement. Any surplus will be returned with receipted account.

SCHOOL FOR DEAF-MUTES, SUMNER, NEAR CHRISTCHURCH.

UNDER THE CONTROL AND SUPERVISION OF THE EDUCATION DEPARTMENT.

Director : MR. J. E. STEVENS.

F OR Deaf Children of sound intellect. The pupils are taught to use and understand ordinary speech. The full charge for board and education is £40 a year, but less is accepted from parents who cannot afford to pay this amount. In case of necessity admission is free.

By the Education Act, the education of deaf children between the ages of seven and sixteen is made compulsory. A child is, as a rule, best fitted to begin the school course at about the age of six, but advice should be obtained as soon as any sign of deafness is observed.

The following classes of deaf children are admitted :--

- 1. Children born deaf, or who have lost their hearing before learning to speak.
- 2. Children who can hear a little, but are too deaf to be taught in an ordinary school.
- 3. Children who have lost their hearing after having learned to speak.

Parents and other persons acquainted with such cases above the age of four are invited to communicate with the Director, or with

THE SECRETARY FOR EDUCATION, Wellington.

CONTENTS.

		_		PAGE
Advertisements (PRIVATE)	••	•	•	3435
APPOINTMENTS	••		••	3408, 3415
BANKRUPTON NOTICES			••	3434
OROWN LANDS NOTIOES		••	••	3416
LAND-				
Crown Land, Propose			•••	3407
Experimental Farm, 7 Kauri-gum Industry A	cts, V	Vithdrawi	ng Land	
Operation of the National Endowment,	 for 9		••	3399 3400
Native School, Taken	for		••	3393
Public School, Resume	ed fo	ra		3392
Recreation Reserve by	ough	nt under I	Part II o	of the
Public Reserves and Renewable Lease, Sele				3395 3404
Reserve, Changing the			ortion of	
Reserved temporarily				3404
Road proclaimed and			••	3391
Road Purposes, Taken Roads declared to be C Roads stopped, Govern Sale by Public Auction Sale or Selection	for		••	8393
Roads stopped Govern	ount	y Roads	••	3398 3394
Sale by Public Auction	JUIGD			3403
Sale or Selection	••	••	••	3401
Scenery Preservation .	Act,	Reserved	under th	e 3392
Second Recommo declare	2			9900
Settlement, for Selection	ion na th	 Tering	off of	·· 3400
Township, Change of 1	Name	of	-011 01	3391
Stente Reserve declare Settlement, for Selecti Streets, &c., Authorizi Township, Change of I Village Settlement, A	men	ding Teri	ms and	Con-
	••	·	••	3395
LAND TRANSFEE ACT NOTIC	128			.3434
MAORI LAND ADMINISTRATIC	N N	OTICES	•••	3428
MISCELLANEOUS-				
	s of (Court of		3395
Appeal, Fixing Sitting Bonus for the Product	ion c	f Quicksi	lver	8414
Closing-day of Shops a	ppoi	nted, Stat		3413
Closing-hours of Shop Customs Duties Act, M	8 Tinia	 ter's Decis	 sions nn	3413 der 3415
Government Railways				
Preparation of Docu	men	ts issued u	under the	e 3398
Education Board, Elec				3415
Industrial Conciliation				~
posed Cancellations Interpreters' Licenses			••	3415 3409
Land Board, Meetings Land-settlement Assoc Mining Act : Certain P	iatio	n incorpoi	rated	3399
Patent, Application for Polls for Proposed Los	nes Line	foration o	n nabsec	1 3410 3412
Regulations under the				3395
Regulations under the	Pha	rmacy Act	t	3409
Regulations under the	Stat	e-guarante	eed Adv	
Act Regulation under the l	 Mnni	ainal Com		3396
Amended				
Resignation of Cadet	••	••	••	3408
Resolutions under the				
Statutory Declaration	в, Рс	stmasters	appoint	D (A O
take and receive Stock Act, Declaring a	Die	 Ase under	the	3408 3400
Subsidies to Public Lil				3412
Trustee of Drainage D	istric	t appoint		3408
Trustees of Public Cen	neter	ies appoin	nted	3407
NATIVE LAND COURT NOTIC	ES	••	••	3420
Shipping-				
Notices to Mariners	••	•• ••	•. In ad	3414

River and Extended-river Limits defined

... 8414

By Authority: JOHN MACKAY, Government Printer, Wellington.